
- cClellan-Kerr Arkansas River Navigation System (MKARNS) is the waterway's official name sonamed by an Act of Congress, 1/5/1971 (PL91-649).
- ▲ The MKARNS is 445-miles long and includes the Verdigris, Arkansas, and White Rivers. The System has an elevation differential of 420 feet from its beginning at mile 600 on the Mississippi River to the head of navigation near Tulsa.
- ▲ The MKARNS is a multi-beneficiary system: water supply, navigation, fish and wildlife, recreation, hydropower generation, and flood control (when considered as part of the Arkansas River Basin Project and its upstream reservoirs that control water flows).
- ▲ There are 18 locks and dams 13 in Arkansas and 5 in Oklahoma; each lock chamber is 110' wide x 600' long and can handle 8 barges and a towboat.
- ▲ The U.S. Army Corps of Engineers maintains a 9 ft. channel depth on the MKARNS. Congress authorized a 12 ft. draft in 2005 but never appropriated funds. The current total of 1,500 short tons of capacity could be increased by 200 tons for each additional foot of draft.
- ▲ The MKARNS serves a 12-state region due to the Port of Catoosa being the most westerly inland river port that is ice free 24/7/365. The states include AR, OK, KS, TX, CO, MO, NE, MN, SD, ND, MT, and ID.
- ▲ There are three designated Foreign Trade Zones on the MKARNS at the Ports of Little Rock, Muskogee and Catoosa. 42 countries have traded commerce with the Arkansas River Basin Region via the MKARNS.
- ▲ The MKARNS status changed from a moderate to high-use waterway system in February 2015 after the Waterborne Commerce Statistic Center (WCSC) showed the 5 year average to be 3.3 billion ton-miles.



- ▲ The Marine Highway M40 was upgraded from a "Connector" to a "Corridor" in 2015. Oklahoma and Arkansas were the first states to utilize Marine Highway Signage recognizing the MKARNS as part of the overall freight network in both states.
- ▲ Consolidated Grain and Barge operates 4 river facilities along the MKARNS with 3 in Oklahoma and 1 in Arkansas.
- ▲ Prime industrial sites are available at the Port of Muskogee.

- ▲ Federal cost of the System was \$1.2 billion. Add to that\$186.1 million for construction of Montgomery Point Lock & Dam (completed in 2004), for a total cost of \$1.39 billion.
- ▲ Flood damages prevented by Arkansas River Basin projects under the jurisdiction of the Corps' Tulsa District totaled \$552 million in FY 2015. Cumulative damages prevented through 2015 equal more than \$11 billion.
- ▲ In 2016, 1,282 recreational vessels locked through Oklahoma's <sup>5</sup> locks; 2,100 locked through Arkansas' 13 locks.
- ▲ In 2015, 203,829 pleasure boats were registered in Oklahoma; 171,268 registered in Arkansas.



- ▲ The University of Tulsa's women's rowing team practices on the MKARNS just south of the Port of Catoosa.
- ▲ To fill 1 barge of bulk commodities at a 9 ft. draft it takes 15 jumbo railcars or 60 large semis. One barge carries up to 1,500 tons, while a railcar holds 100 tons, and a large semi-truck transports 26 tons.
- ▲ It is estimated that moving the current waterway traffic to rail would increase both fuel usage and raise CO2 emissions by nearly 40%. Using trucks to haul the same freight would increase fuel usage and CO2 emissions by 270%.
- ▲ A 2014 study showed that moving freight by barge resulted in cost savings of \$156.1 million for Oklahoma farmers, manufacturers and consumers, compared to the cost of alternative overland modes.
- ▲ If Oklahoma's 5,928,612 tons of waterborne commerce were transported by alternative methods, it would require 228,024 trucks or 59,286 railcars respectively.
- ▲ If the entire system of the MKARNS's 11,542,149 tons of waterborne commerce were transported by alternative methods, it would require 443,929 trucks or 115,422 railcars respectively.
- ▲ The MKARNS shipped 42.1 million bushels of wheat and 50.8 million bushels of soybeans in CY16.
- ▲ If you would like to be included on the mailing list for annual calendars, locking-through instructions, maps or have general questions, please email <a href="mailto:waterways@odot.org">waterways@odot.org</a> for additional information.

### Waterways Branch

### Oklahoma Department of Transportation

4002 N. Mingo Valley Expressway

Tulsa, OK 74116-5002

918.838.9933; FAX: 918.834.5233

E-mail: waterways@odot.org

### **Arkansas Waterways Commission**

101 E. Capitol, Suite 370 Little Rock, AR 72201

501.682.1173; FAX: 501.682.1196

E-mail: waterway@mail.state.ar.us

## Tulsa District – Navigation Office U.S. Army Corps of Engineers

114302 S. 4629 Rd. Sallisaw, OK 74955 918.775.4475

Little Rock District
Navigation & Maintenance Section
U.S. Army Corps of Engineers
P.O. Box 867
Little Rock, AR 72203
501.324.5739

# NAVIGATION CHARTS

To purchase or download navigation charts for the McClellan-Kerr Arkansas River Navigation System, please access the following USACE web sites:

Tulsa District: www.swt.usace.army.mil/
Little Rock District: www.swl.usace.army.mil/
Other Rivers/Districts: www.usace.army.mil/

#### **Profiles of Ports & Terminals on the MKARNS**

For a detailed description of ports & terminals on the MKARNS, please access the web site of the Arkansas-Oklahoma Port Operators Association:



www.aopoa.net

### Oklahoma Boating Laws Handbook

www.boat-ed.com/oklahoma/handbook/book.html

The Oklahoma Department of Transportation (ODOT) ensures that no person or group of persons shall, on the grounds of race, color, sex, religion, national origin, age, disability, retaliation or genetic information, be excluded from participation in, be denied the benefits of, or be otherwise subjected to discrimination under any and all programs, services, or activities administered by ODOT, its recipients, sub-recipients, and contractors. To request an accommodation please contact the ADA Coordinator at 405-521-4140 or the Oklahoma Relay Service at 1-800-722-0353. If you have any ADA or Title VI questions email ODOT-ada-titlevi@odot.org.



# 2017 INLAND

**WATERWAY** 

**FACT SHEET** 



Waterways Branch 4002 N. Mingo Valley Expressway Tulsa, OK 74116-5002 PH: 918.838.9933

FAX: 918.834.5233 waterways@odot.org

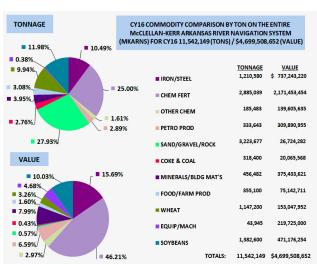
www.ok.gov/odot/Programs and Projects/Waterways/

# 2016 Tonnage

2016 tonnage on the <u>entire</u> McClellan-Kerr Arkansas River Navigation System totaled 11.5 million tons, with a value of \$4.7 billion. Oklahoma's 2016 waterborne commerce totaled 5.9 million tons, with a value of \$2 billion.

### Iron & Steel

1,210,580 tons	\$ 737,243,220
<b>Chemical Fertilizer</b>	
2,885,039 tons	\$ 2,171,453,454
Other Chemicals	
185,483 tons	\$ 139,605,635
Petroleum Products	
333,643 tons	\$ 309,890,955
Sand, Gravel & Rock	
3,223,677 tons	\$ 26,724,282
Coke & Coal	
318,400 tons	\$ 20,065,568
Minerals/Bldg Mat's	
456,482 tons	\$ 375,433,621
Other Grains	
355,100 tons	\$ 75,142,711
Wheat	
1,147,200 tons	\$ 153,047,952
Equip/Machines	
43,945 tons	\$ 219,725,000
Soybeans	
1,382,600 tons	\$ 471,176,254



Graph represents the entire MKARNS tonnage and value by commodity.

- ▲ Inland waterways are located in Alabama, Arkansas, Florida, Georgia, Illinois, Idaho, Indiana, Iowa, Kansas, Kentucky, Louisiana, Minnesota, Mississippi, Missouri, Nebraska, North Carolina, Ohio, Oklahoma, Oregon, Pennsylvania, South Carolina, Tennessee, Texas, Virginia, Washington, West Virginia, and Wisconsin. 41 states are directly served by the U.S. Army Corps of Engineers ports and waterways.
- ▲ The United States exports approximately one-quarter of the grain it produces. On average, this includes nearly 45% of U.S.-grown wheat, 35% of U.S.-grown soybeans, and 20% of U.S.-grown corn.
- ▲ Studies have shown that without barge competition, agricultural shippers pay higher rail and highway transportation costs the farther they are from an inland waterway.
- ▲ On average, one gallon of fuel moves one ton: Barge 576 miles; Rail car 413 miles; Semi-truck 155 miles.
- ▲ River transportation creates almost ZERO noise pollution; not so with trains or trucks.
- ▲ According to the EPA, towboats emit 35% 60% fewer pollutants than locomotives or trucks. The use of one barge eliminates the potential exhaust from 60 semi-trailer trucks or the power used to move 15 railcars.



- ▲ Hydropower facilities, built and maintained by the Corps, produce nearly a third of the nation's total hydropower output, powering nearly 10 million households.
- ▲ Inland waterway transportation supports around 70,000 jobs in water transportation and around 800,000 jobs at industries dependant on barge-oriented commodities.
- ▲ Towboat operators pay a 29-cent per gallon diesel fuel tax that goes into the Inland Waterways Trust Fund, and a 4.3-cent tax earmarked for deficit reduction.
- ▲ Investments in inland river navigations infrastructure are investments in the long-term strength and security of the nation to keep the U.S. a major player in the global market.

## Did you know . . .

...that if waterborne cargo were diverted to highways, two inches of asphalt would be needed to increase the pavement thickness of 126,000 land miles of intercity Interstate? The effects would be greater for highways parallel to waterways.

...that President Richard M. Nixon dedicated the McClellan-Kerr Arkansas River Navigation System at a June 1971 ceremony at the Tulsa Port of Catoosa?

## **Teachers & Students**



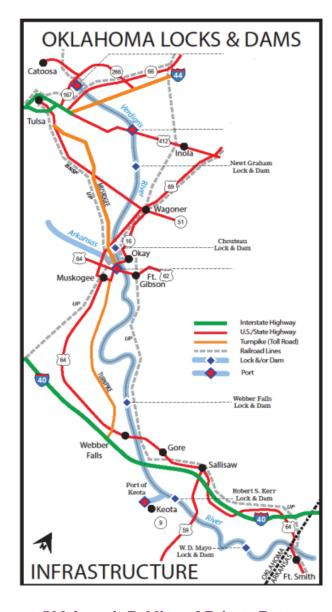
Get involved in the excitement at the Tulsa Port of Catoosa by visiting the Oklahoma Maritime Education Center. The free exhibit

features interactive video kiosks teaching about the history and economic impact on Oklahoma. Also, see the Port's first towboat, the M/V Charley Border while on a tour. To schedule a classroom excursion, contact: 918.266.2291 <a href="www.tulsaport.com">www.tulsaport.com</a>



The Roll-on/Roll-off Low Water Wharf is a public dock operated by the **Tulsa Port of Catoosa** for transferring over-dimensional or overweight project cargo such as giant processing equipment used in refineries.

"This publication, printed by The Oklahoma Department of Transportation is issued by ODOT, as authorized by the Secretary of Transportation." 1,000 copies have been prepared and distributed at a cost of \$0.12 each. Copies have been deposited with the Publications Clearinghouse of the Oklahoma Department of Libraries.



### Oklahoma's Public and Private Ports

Tulsa Port of Catoosa
Oakley's Port 33
CGB Enterprises, Incorporated at
Oakley's Port 33/ Wagoner /Webbers Falls
Port of Muskogee
Frontier Terminal, LLC - Muskogee
Georgia Pacific - Muskogee
Port of Keota - Livestock Nutrition Center