OKLAHOMA TRANSPORTATION COMMISSION

At Large - Chairman, Gene McKown, Norman (405) 364-1152

District 1 – Member Bob Coburn, Muskogee, (918) 869-7495

Adair, Cherokee, Haskell, McIntosh, Muskogee, Okmulgee, Sequoyah, Wagoner

District 2 - Member, James L. Grimsley, Calera, (405) 514-7365

Atoka, Bryan, Choctaw, Latimer, LeFlore, McCurtain, Marshall, Pittsburg, Pushmataha

District 3 - Secretary, T.W. Shannon, Oklahoma City, 405-946-2265

Coal, Cleveland, Garvin, Hughes, Johnston, Lincoln, McClain, Okfuskee, Pontotoc, Pottawatomie, Seminole

District 4 - Member Don Freymiller, Oklahoma City, (405) 792-8000

Canadian, Garfield, Grant, Kay, Kingfisher, Logan, Noble, Oklahoma, Payne

District 5 - Member, David Dyson, Elk City, (580) 225-0450

Beckham, Blaine, Custer, Dewey, Greer, Harmon, Jackson, Kiowa, Roger Mills, Tillman, Washita

District 6 - Member Bobby J. Alexander, Woodward, (580) 254-3232

Alfalfa, Beaver, Cimarron, Ellis, Harper, Major, Texas, Woods, Woodward

District 7 - Member, Stephen LaForge, Chickasha, (405) 222-3050

Caddo, Carter, Comanche, Cotton, Grady, Jefferson, Love, Murray, Stephens

District 8 - Vice-Chairman, Member Robert Peterson, Tulsa (918) 281-2673

Craig, Creek, Delaware, Mayes, Nowata, Osage, Ottawa, Pawnee, Rogers, Tulsa, Washington

Secretary of Transportation – Tim J. Gatz (405) 425-3602

Oklahoma Department of Transportation

•	•	
Executive Director	Tim J. Gatz	522-1800
Deputy Director	Dawn Sullivan	521-4768
Chief Engineer	Brian Taylor	521-2701
Director of Finance & Administration	Chelley Hilmes	521-2591
Director of Operations	Darren Saliba	521-4675
Director of Engineering	Tim Tegeler	521-6916
Director of Capital Programs	Rick Johnson	522-6000
Interagency Liaison & PR Advisor	Terri Angier	521-6004
General Counsel	Sarah Penn	521-2630
Bridge Division	Steve Jacobi	521-2606
Civil Rights	Jenny Allen	521-2072
Construction Division Engineer	John Leonard	521-2561
Environmental Programs Division	Siv Sundaram	521-3050
Facilities Management Division	Ken Phillips	522-7605
Human Resources Division	Scott Lange	521-2194
Lake/Industrial Access Programs	Mitch Surrett	522-0290
Legal Division	Lisa Endres	521-2681
Local Government Division	Shelly Williams	521-2553
Maintenance Division	Taylor Henderson	521-2557
Materials Division	Matt Romero	521-2677
Media & Public Relations	Brenda Perry (Acting)	521-6006
Office Engineer	Anthony Delce	521-2625
Office of Mobility & Public Transit Division	Ernie Mbroh	521-2584
Office Services	Jamie Bleeker	521-2587
Operations Review & Evaluation Division	Holly Lowe	521-4708
Procurement	Jennifer Hankins	522-6792
Project Management Division	Daniel Nguyen	522-3618
Rail Programs Division	Jared Schwennesen	521-4203
Right-of-Way Division	Robert Blackwell	521-2661
Roadway Design	Caleb Austin	521-2695
Strategic Asset & Performance Management	Matthew Swift	521-2671
Survey Division	Kyle King	521-2621
Traffic Engineering Division	Chad Pendley	521-2861
	•	

ODOT Field Divisions

Location and Division Engineer	<u>Phone</u>	<u>Fax</u>
Div. 1, Muskogee, Chris Wallace	(918)687-5407	(918)687-9955
Div. 2, Antlers, Anthony Echelle	(580)298-3371	(580)298-6152
Div. 3, Ada, Ron Brown	(580)332-1526	(580)332-0261
Div. 4, Perry, Trenton January	(580)336-7340	(580)336-7350
Div. 5, Clinton, Brent Almquist	(580)323-1431	(580)323-1430
Div. 6, Buffalo, Ron McDaniel	(580)735-2561	(580)735-2248
Div. 7, Duncan, Jay Earp	(580)255-7586	(580)255-5064
Div. 8, Tulsa, Randle White	(918)838-9933	(918)832-9074



AGENDA FOR THE TRANSPORTATION COMMISSION MEETING

DATE: Monday, August 3, 2020

TIME: 11:00 a.m.

PLACE: Teleconference

Due to state agency COVID-19 precautions and in compliance with Gov. Kevin Stitt's executive orders and recently-passed legislation, the Monday, August 3 meeting of the Oklahoma Transportation Commission will be held as a <u>virtual meeting via video teleconference</u> pursuant to the Oklahoma Open Meeting Act, as amended by Senate Bill 661. Use one of the two methods below to access the meeting.

Commissioners will be joining the meeting by video teleconference and will be given a phone number and access code specifically for them that allows them to listen and ask questions. To uphold social distancing, only a limited number of staff will physically be in the commission room that day to present agenda items.

The Oklahoma Transportation Commission meeting teleconference will be available through two options. Transportation industry partners and the general public must choose only one of the two options below to access the meeting:

To watch:

Public access meeting link: http://www.ustream.tv/channel/odot-monthly-commission-meeting Make sure the volume on your PC (or other device) as well as the Ustream volume are turned up.

To listen only:

Dial this phone number, toll free: 1-669-900-6833

When prompted, dial in the Meeting Number: 989 0292 8670

Special Note: The public access will be monitored by ODOT to ensure that if the audio connection is lost or interrupted, the meeting will be stopped and not resumed until an audio connection is restored.

In such a circumstance, if the audio connection is not restored within thirty (30) minutes, the meeting will be deemed adjourned at the time the audio connection was lost and the meeting shall be reconvened at 1:30 pm on the same date as identified for the originally scheduled meeting.

If an audio connection cannot be restored at the time scheduled to reconvene the meeting, then the meeting shall be reconvened on the next business day at 9:00 am and thereafter on the next business day at 9:00 am until an audio connection is restored.

This meeting will be electronically recorded and audio livestreamed from 200 NE 21st Street, Oklahoma City, OK 73105.

Public Access to complete Commission Packet: www.odot.org/meetings

ITEMS TO BE PRESENTED BY COMMISSION CHAIRMAN

Call to Order

Roll Call - Commission Secretary

ANNOUNCEMENTS AND PRESENTATIONS

Presentation of 2019 Safety Awards including the Director's Safety Excellence, the Progressive Excellence, and the Governor's Safety Excellence Awards – **Mr. Henderson**

ITEM TO BE PRESENTED BY THE SECRETARY TO THE COMMISSION

89. Approval of the Minutes of the Transportation Commission Meeting of July 6, 2020

CONSENT DOCKET TO BE PRESENTED BY COMMISSION CHAIRMAN

90. Programming of Federal Railroad Crossing Safety Funds - Section 130 Title 23 Funds - Mr. Schwennesen

a) Beckham County - Commission District V

In Elk City, Construction funding for a Signal and Surface project which includes the installation of cantilever-mounted flashing light signals with gate arms and a 72' concrete surface at intersection of E. 7th St, with the Farmrail Corporation Railroad mainline. Total cost is \$467,549.00

b) Custer County - Commission District V

Near Indianapolis, Construction funding for a Signal and Surface project which includes the installation of pedestal-mounted flashing light signals with gate arms and two 32' concrete crossing surfaces at intersection of Custer City Road with the Farmrail Corporation mainline. Total cost is \$353,084.00

c) Tillman County - Commission District V

In Manitou, Construction funding for a Signal and Surface project which includes the installation of pedestal-mounted flashing light signals with gate arms and two 32' concrete crossing surfaces at intersection of SH-5C, with the Grainbelt Corporation Railroad mainline. Total cost is \$372,578.00

91. Safety Improvement Projects - Mr. Pendley

Commissioner Districts II, VI and VII

We have received a request from the Division II, VI, and VII Engineers for the purchase of solar powered equipment for the installation of new school zones at the following locations:

- One location along SH 31, in the City of Krebs, Pittsburg County in District II, to include school zone advanced warning signs with flashing beacons, and pavement marking improvements. Estimated Cost \$8,000.00
- One location along US 70, in the Town of Fort Towson, Choctaw County in District II, to include school zone advanced warning signs with flashing beacons, Rectangular Rapid Flashing Beacons, and pavement marking improvements. Estimated Cost \$16,000.00
- 3. Two locations along US 183, in the City of Woodward, Woodward County in District VI, to include school zone advanced warning signs with flashing beacons, Rectangular Rapid Flashing Beacons, and pavement marking improvements. Estimated Cost \$32,000.00

- 4. One location along US 412, in the City of Woodward, Woodward County in District VI, to include school zone advanced warning signs with flashing beacons, Rectangular Rapid Flashing Beacons, and pavement marking improvements. Estimated Cost \$16,000.00
- 5. One location along SH 34, in the City of Woodward, Woodward County in District VI, to include school zone advanced warning signs with flashing beacons, and pavement marking improvements. Estimated Cost \$8,000.00
- 6. One location along SH 50, in the Town of Mooreland, Woodward County in District VI, to include school zone advanced warning signs with flashing beacons, and pavement marking improvements. Estimated Cost \$8,000.00
- 7. One location along US 64, in the Town of Forgan, Beaver County in District VI, to include school zone advanced warning signs with flashing beacons, and pavement marking improvements. Estimated Cost \$8,000.00
- 8. One location along SH 89, in the Town of Ringling, Jefferson County in District VII, to include school zone advanced warning signs with flashing beacons. Estimated Cost \$8,000.00
- 9. One location along SH 92, in the unincorporated area near Friend School, Grady County in District VII, to include school zone advanced warning signs with flashing beacons. Estimated Cost \$8,000.00
- 10. One location along US 62, in the Town of Verden, Grady County in District VII, to include school zone advanced warning signs with flashing beacons, and pavement marking improvements. Estimated Cost \$8,000.00

The total equipment is estimated to cost \$120,000.00

92. Speed Zone Revisions - Mr. Pendley

- a) Logan and Garfield Counties District IV various locations along SH-33, SH-105 and US-60
- b) Comanche County District VII various locations along SH-281A in the town of Geronimo
- c) Carter County District VII various locations along US-177 in the town of Dickson

93. Land Sales - Mr. Phillips

- a) Oklahoma County District IV located along the south side of SH-152 at the intersection of SW 74th Street in Oklahoma City \$51,313.13
- b) Jackson County District V located on the south side of US-62, approximately 0.42 miles east of N. Veterans Drive in Altus \$5,600.00
- c) Texas County District VI located along the south side of US-54 at the SW intersection with Colen Street (Block 17) in Tyrone \$4,000.00
- d) Texas County District VI located along the south side of US-54 at the SW intersection with Colen Street (Block 25) in Tyrone Marshall County \$1,300.00
- e) Woodward County District VI located along the south side of US-412 at the SW intersection with CR-2070 east of Woodward \$20,001.00
- f) Creek County District VIII located along the south side of SH-66 at the NE intersection with Buffalo Street in Kellyville \$1,023.29

g) Creek County – District VIII – located along the south side of SH-66 at the SE intersection with Allen Street in Kellyville - \$4,500.00

END OF CONSENT DOCKET

ITEM TO BE PRESENTED BY STATE TRAFFIC ENGINEER - Mr. Pendley

94. Rural Interstate Speed Zone Revisions

- a) Multiple Counties Districts III, IV & VII various locations Statewide on Interstate Highway 35
- b) Multiple Counties District I, III, IV, V, & VII various locations Statewide on Interstate Highway 40

ITEMS TO BE PRESENTED BY DIRECTOR OF ENGINEERING - Mr. Tegeler

95. Programming Item

Pottawatomie County – District III - a project to repair vehicle impact damage to bridge on I-40 EB over US-177 SB, located 8.1 miles east of the Oklahoma County Line in Pottawatomie County - \$45,000 - Party responsible for the damage is unknown.

96. Engineering Contracts

a) Payne County – District IV – (CI-2146) to prepare construction plans for SH-18: from SH-33, extending north 2 miles to E690

CI-2146 Freese & Nichols, Inc.

\$915,909.00

b) Greer County – District V – to prepare construction plans for SH-6, northbound lanes beginning 1.0 mile north of SH-9 and extending north 4.0 miles

CI-2200 CP&Y, Inc.

\$592,700.00

97. Engineering Contract Supplements

a) Statewide - All Districts - On-Demand Traffic Engineering Services

EC-2059A Supplement 2 Freese and Nichols, Inc.

\$250,000.00

b) Cherokee County - District I - This supplement is for additional engineering to develop final construction plans for SH-82: from SH-51 Spur extending north and west to town of Gideon

EC-1369 Supplement 9

Garver, LLC

\$280,550.00

c) Wagoner County - District I – This supplement is for additional engineering to develop final construction plans for US-69 bridges over UP R.R. (northbound) 0.7 miles and 1.5 north of SH-51 junction

EC-1916

Supplement 2

Professional Engineering Consultants, P.A. \$66,720.00

ITEMS TO BE PRESENTED BY CONSTRUCTION DIVISION ENGINEER - Mr. Leonard

98. Change Orders with Cumulative Total of \$75,000.00 or Less - Information Only

- a) Atoka County US-69 NHPP-013N(174)PM / 30411(04), \$34,860.00, 0.18%
- b) Atoka County US-69 NHPP-013N(181)3P / 34254(04), \$4,950.00, 0.41%
- c) Choctaw County US-70 SSR-212N(046)SR / SSR-022N(221)SR / 33944(04), \$53,658.10, 1.67%
- d) Cimarron County Co. Rd. CIRB-213C(024)RB / 24826(08), \$24,802.98, 0.83%

- e) Cleveland County I-35 MC-3500(090)MD / 34760(04), \$0.00, 0.00%
- f) Comanche County I-44 STP-216F(082)PM / 28782(05), \$38,093.89, 6.56%
- g) Craig County SH-10 STP-218C(059)SS / 29068(04), \$4,469.09, 0.22%
- h) Garvin County I-35 SBR-125N(201)SB / 28184(04), \$24,325.56, 0.69%
- i) Marshall County Co. Rd. CIRB-248D(039)RB / 29985(04), \$58,604.54, 3.60%
- j) McIntosh County Co. Rd. STP-246C(030)CI / 29374(04), \$247.50, 0.02%
- k) Murray County I-35 HSIPG-243F(033)TR / 34144(04), \$6,933.84, 0.27%
- I) Muskogee County Co. Rd. CIRB-251C(095)RB / 29383(04), \$39,563.40, 3.21%
- m) Noble County Co. Rd. CIRB-252D(019)RB / 29867(04), \$1,650.00, 0.38%
- n) Oklahoma County Co. Rd. STP-255D(499)CO / 32591(04), \$9,788.22, 1.92%
- o) Okmulgee County US-75 NHPP-256N(034)PM / HSIPG-256N(041)PM / 28967(04), \$8.00, 0.00% Underrun
- p) Okmulgee County Ct. St. TAP-256D(043)TP / 32991(04), \$22,188.00, 2.87%
- q) Ottawa County Co. Rd. CIRB-258D(051)RB / 30709(04) #1, \$21,459.00, 3.43%
- r) Ottawa County Co. Rd. CIRB-258D(051)RB / 30709(04) #2, \$7,080.00, 1.13%
- s) Payne County I-35 E-SAP-3500(088)ES / 34596(04), \$11,131.74, 1.73%
- t) Pittsburg County US-69 SSP-013N(176)PM / 34329(04), \$12,648.68, -0.20% Underrun
- u) Pushmataha County US-271 STP-264B(062)PM / STP-264C(063)PM / 28835(04), \$2,967.40, 0.14%
- v) Rogers County Ct. St. STP-266B(072)IG / 33314(04), \$46,273.60, 5.72%
- w) Stephens County US-81 HSIPG-269N(050)AD / 32939(04), \$26,546.17, 8.28%
- x) Tulsa County US-64 SBR-272N(292)SB / 30604(04), \$1.44, -0.00% Underrun
- y) Tulsa County SH-11 STP-272B(266)PM / 31885(04), \$2,250.00, 0.13%
- z) Tulsa County I-44 HSIPG-272F(180)TR / 32626(04), \$3,359.82, 0.88%
- aa) Wagoner County SH-51 NHPP-273N(053)3P / SSR-273N(054)SR / 32791(04), \$37,879.20, 1.75%

99. Change Orders with Cumulative Total Greater than \$75,000.00

- a) Beckham County SH-6 STP-205B(076)PM / ACNHPPI-4000(061)PM / 30998(04), \$106,720.00, 0.37%
- b) Choctaw County Co. Rd. STP-112D(078)Cl / 24821(04), \$283,766.00, 5.29%
- c) Comanche County I-44 SBR-4400(056)SB / 33886(04), \$100,000.00, 10.06%
- d) Creek County SH-48 STP-219B(054)SS / 27925(04), \$15,431.50, 0.18%
- e) Custer County SH-54 STP-120C(133)PM / 24145(10), \$342,224.74, 5.25%
- f) Ellis County SH-15 NHPP-223N(011) / 24223(04), \$221,860.00, 2.97%
- g) Major County SH-58 SBR-247C(025)SB / 29477(04), \$76,433.40, 1.84%
- h) McClain County I-35 NHPPI-3500-(074)PM / 27220(04) #3, \$1,071,974.84, 11.87%
- i) McClain County I-35 NHPPI-3500-(074)PM / 27220(04) #4, \$900.00, -0.01% Underrun
- j) McClain County Co. Rd. STP-244D(066)Cl / 30111(04), \$120,694.80, 8.02%
- k) McIntosh County Co. Rd. CIRB-246C(039)RB / 28502(04), \$97,470.00, 2.38%
- I) McIntosh County US-69 NHPP-246N(027) / 29755(04), \$25,602.32, -0.10% Underrun
- m) Okfuskee County SH-48 STP-254C(035) / 28919(04), \$17,646.00, 0.52%
- n) Oklahoma County I-35 NHPPI-3500-(066)FP / 27897(04), \$327,349.98, 1.12%
- o) Oklahoma County Ct. St. STP-255C(430)(431)AG / 31102(04), \$95,785.07, 2.42%
- p) Okmulgee County Co. Rd. STP-256C(044)Cl / 31193(04), \$76,248.40, 4.66%
- g) Seminole County US-270 STP-167B(122)PM / 21006(07) #4, \$21,285.69, 0.18%
- r) Seminole County US-270 STP-167B(122)PM / 21006(07) #5, \$84,745.00, 0.72%
- s) Seminole County SH-56 STP-267C(045)SS / 28911(04), \$48,256.82, 1.62%
- t) Tulsa County Ct. St. STP-272C(259)IG / 32541(04), \$12,144.15, 0.84%
- u) Woodward County Co. Rd. CIRB-177C(113)RB / 27407(04), \$1,453,837.80, 22.92%

ITEMS TO BE PRESENTED BY THE COMPTROLLER DIVISION

100. Proposed Bid Openings - Mr. Hackney, Project Funding Manager

- a) Final October, 2020 Proposed Bid Opening
- b) Tentative November, 2020 Proposed Bid Opening

101. Damages to State Property - Ms. Williams, Budget and Reporting Manager

- a) Mr. Cervantes McClain County \$2,027.04
- b) Mr. Martin Cleveland County \$964.50
- c) Ms. Moreno Oklahoma County \$6,263.83
- d) Ms. Davis Bryan County \$934.09
- e) Mr. Shockley, Jr. Oklahoma County \$15,636.83

ITEM TO BE PRESENTED BY LOCAL GOVERNMENT DIVISION ENGINEER - Ms. Williams

102. Presentation of the proposed CIRB 5 Year County Work Plan (2021-2025)

The Department has worked with the County Circuit Engineering Districts from across the State to compile an update to the 5 Year CIRB plan.

Funding for the CIRB program is currently derived from a portion of the revenues accruing from the Motor Vehicle and Registration Act as authorized in HB 2249.

The Plan was developed with consideration for the critical needs of the County Transportation System within the financial constraints of funding projected to be available to the program.

The CIRB Plan to improve the county road system includes:

- Approximately \$879 million in improvements
- Replacement or rehabilitation of 313 county bridges
- Replace or restore 151 Structurally Deficient or Functionally Obsolete
- 22 bridges incorporating recycled I-40 Crosstown bridge beams
- Improvements to 585 miles of county roads

ITEM TO BE PRESENTED BY THE OFFICE ENGINEER - Mr. Delce

103. Awards

July 23, 2020 - Regular Letting

ITEM TO BE PRESENTED BY THE DIRECTOR - Mr. Gatz

104. Director's Report

Information Only: No Commission action required.

ITEM TO BE PRESENTED BY COMMISSION CHAIRMAN

105. Adjournment Motion

The Oklahoma Department of Transportation (ODOT) ensures that no person or groups of persons shall, on the grounds of race, color, sex, religion, national origin, age, disability, retaliation or genetic information, be excluded from participation in, be denied the benefits of, or be otherwise subjected to discrimination under any and all programs, services, or activities administered by ODOT, its recipients, sub-recipients, and contractors. To request an accommodation please contact the ADA Coordinator at 405-521-4140 or the Oklahoma Relay Service at 1-800-722-0353. If you have any ADA or Title VI questions email ODOT-ada-titlevi@odot.org.

FOR PRESENTATION AT COMMISSION MEETING AUGUST 3, 2020

SUBJECT: 2019 Safety Awards Presentation

Today's presentation will include a video of this year's winners, as they are not able to join in person.

- The Director's Safety Award is awarded to a Division's top work crew. To win this
 award, the work crew is selected by the Division for its outstanding work in keeping
 a safe building space, training and equipment maintenance.
- The Progressive Excellence Award is awarded to the ODOT Division which demonstrated the greatest improvement during the year. This award is based on the Division safety performance compared to their previous year.
- The Governor's Safety Excellence Award is the top ODOT award a Division can receive. It is presented each year to the Division with be best overall accident rating for the past year, measured by safety standards. The award takes into consideration the accident incident rate, lost time due to accidents, lost work days and accident severity.

FOR PRESENTATION AT COMMISSION MEETING OF AUGUST 3, 2020

AGENDA ITEM NO.:

90

SUBJECT:

Programming of Federal Railroad Crossing Safety Funds-Section 130

Title 23 Funds

COUNTIES:

Beckham, Custer & Tillman

COMMISSIONER DISTRICTS: V

Item(s) below qualify for safety improvements in Oklahoma under Section 130 of the Highway Safety Act. These railroad crossing improvements could include signal installations, signal preemption improvements, surface installation, concrete median installation, crossing elimination by closure, lens upgrades, crossbucks, advance warning signs, pavement markings and clearing of sight obstructions at grade crossings.

a) Beckham County - Commission District V

In Elk City, Construction funding for a Signal and Surface project which includes the installation of cantilever-mounted flashing light signals with gate arms and a 72' concrete surface at intersection of E. 7th St, with the Farmrail Corporation Railroad mainline. Total cost is \$467,549.00. 90% Federal-aid grade crossing funds and 10% matching City funds for the signals. 90% Federal-aid grade crossing funds and 10% matching Railroad funds for the surface.

b) Custer County - Commission District V

Near Indianapolis, Construction funding for a Signal and Surface project which includes the installation of pedestal-mounted flashing light signals with gate arms and two 32' concrete crossing surfaces at intersection of Custer City Road with the Farmrail Corporation mainline. Total cost is \$353,084.00. 90% Federal-aid grade crossing funds and 10% matching County funds for the signals. 90% Federal-aid grade crossing funds and 10% matching Railroad funds for the surface.

c) Tillman County – Commission District V

In Manitou, Construction funding for a Signal and Surface project which includes the installation of pedestal-mounted flashing light signals with gate arms and two 32' concrete crossing surfaces at intersection of SH-5C, with the Grainbelt Corporation Railroad mainline. Total cost is \$372,578.00. 90% Federal-aid grade crossing funds and 10% matching State funds for the signals. 90% Federal-aid grade crossing funds and 10% matching Railroad funds for the surface.

COMMISSION APPROVAL IS RECOMMENDED.

			TOTAL	\$467,549.00	\$353,084.00	\$372,578.00	\$32,203.50 \$58,776.40 \$1,193,211.00	
	NDS		CITY/ COUNTY FUNDS	\$14,186.70 \$32,568.20 \$467,549.00	\$9,100.20 \$26,208.20 \$353,084.00	80.00	\$58,776.40	
	O TITLE 23 FU	3 FUNDS	RAILROAD COMPANY FUNDS	\$14,186.70	\$9,100.20	\$8,916.60	\$32,203.50	
	S SECTION 13	E REVOLVING	STATE	80.00	80.00	\$28,341.20	\$28,341.20	
PROJECT LIST	SAFETY FUND	MAINTENANC	FEDERAL	597456M \$420,794.10	\$317,775.60	\$335,320.20	\$1,073,889.90 \$28,341.20	
PROJE	CROSSING	RAILROAD	DOT ID NUMBER	597456M	597421L	671180B		
	FEDERAL AT-GRADE RAILROAD CROSSING SAFETY FUNDS SECTION 130 TITLE 23 FUNDS	STATE OF OKLAHOMA RAILROAD MAINTENANCE REVOLVING FUNDS	DESCRIPTION	Farmrail Corporation	Farmrail Corporation	Grainbelt Corporation		
	FEDERAL AT-	STAI	COUNTY C HIGHWAY/	Elk City 7th Street	Custer City Road	Manitou SH-5C	Grand Totals	
			OA	. <u>v.</u>	5	5		
			COUNTY	Beckham	Custer	Tillman		
			PART NO	B	þ	U		

FOR PRESENTATION AT COMMISSION MEETING OF AUGUST 3, 2020

AGENDA ITEM NO:

91

SUBJECT:

Safety Improvement Projects

Commissioner District II, VI & VII

We have received a request from the Division II, VI, and VII Engineers for the purchase of solar powered equipment for the installation of new school zones at the following locations:

- 1. One location along SH 31, in the City of Krebs, Pittsburg County in District II, to include school zone advanced warning signs with flashing beacons, and pavement marking improvements. Estimated Cost \$8,000.00
- 2. One location along US 70, in the Town of Fort Towson, Choctaw County in District II, to include school zone advanced warning signs with flashing beacons, Rectangular Rapid Flashing Beacons, and pavement marking improvements. Estimated Cost \$16,000.00
- 3. Two locations along US 183, in the City of Woodward, Woodward County in District VI, to include school zone advanced warning signs with flashing beacons, Rectangular Rapid Flashing Beacons, and pavement marking improvements. Estimated Cost \$32,000.00
- 4. One location along US 412, in the City of Woodward, Woodward County in District VI, to include school zone advanced warning signs with flashing beacons, Rectangular Rapid Flashing Beacons, and pavement marking improvements. Estimated Cost \$16,000.00
- 5. One location along SH 34, in the City of Woodward, Woodward County in District VI, to include school zone advanced warning signs with flashing beacons, and pavement marking improvements. Estimated Cost \$8,000.00
- 6. One location along SH 50, in the Town of Mooreland, Woodward County in District VI, to include school zone advanced warning signs with flashing beacons, and pavement marking improvements. Estimated Cost \$8,000.00
- 7. One location along US 64, in the Town of Forgan, Beaver County in District VI, to include school zone advanced warning signs with flashing beacons, and pavement marking improvements. Estimated Cost \$8,000.00
- 8. One location along SH 89, in the Town of Ringling, Jefferson County in District VII, to include school zone advanced warning signs with flashing beacons. Estimated Cost \$8,000.00
- 9. One location along SH 92, in the unincorporated area near Friend School, Grady County in District VII, to include school zone advanced warning signs with flashing beacons. Estimated Cost \$8,000.00
- 10. One location along US 62, in the Town of Verden, Grady County in District VII, to include school zone advanced warning signs with flashing beacons, and pavement marking improvements. Estimated Cost \$8,000.00

The equipment is estimated to cost \$120,000 and will be funded with 100% Federal Safety funds utilized by the Traffic Engineering Division on an annual basis for safety projects. The plans will be prepared by the Department and the installation will be completed by division maintenance forces.

Commission approval is recommended.

FOR PRESENTATION AT COMMISSIONER MEETING OF AUGUST 3, 2020

AGENDA ITEM NO:

92

SUBJECT:

Speed Zone Revisions

A. Various Locations – Commissioner District IV

1. Along SH-33 in Logan County

Length.

65 MPH

Beginning at the Logan & Kingfisher County Line, extending easterly 12.35 miles to a point 0.50 mile west of Academy Road

PRESENTLY NOT ZONED

PRESENTLY POSTED 65 MPH (ZONING CHANGE)

12.35 miles

55 MPH

Beginning at point 0.50 mile west of Academy Road, extending easterly 0.28 mile to a point 0.22 mile west of

Academy Road

PRESENTLY NOT ZONED

PRESENTLY POSTED 55 MPH (ZONING CHANGE)

0.28 mile

45 MPH

Beginning at point 0.22 mile west of Academy Road, extending easterly 0.67 mile to a point 0.45 mile east of

Academy Road

PRESENTLY ZONED 45/55 MPH

PRESENTLY POSTED 45 MPH (ZONING CHANGE)

0.67 mile

35 MPH

Beginning at a point 0.45 mile east of Academy Road, extending easterly 1.48 miles to a point 0.13 mile west

of US 77 (Wentz Street)

25 MPH

SCHOOL ZONE (0.15 mile)

(School)

Beginning at a point 0.11 mile west of 19th Street, extending easterly 0.15 mile to a point 0.04 mile west

of 19th Street

Effective only on regular school days,

from 7:00 am to 8:30 am and from 10:35 am to 11:25 am and from 12:00 pm to 12:50 pm and

from 2:30 pm to 4:00 pm

PRESENTLY ZONED 30/35/45

PRESENTLY POSTED 30/35 MPH (CHANGE)

1.48 miles

30 MPH

Beginning at a point 0.13 mile west of US 77 (Wentz Street), extending easterly 0.78 mile to a point 0.64 mile east of the

US 77 (Wentz Street)

25 MPH

SCHOOL ZONE (0.17 mile)

(School)

Beginning at a point 0.02 mile west of Broad Street, extending easterly 0.17 mile to a point 0.01 mile east of Oak Street

Effective only on regular school days,

from 7:00 am to 8:30 am and from 2:30 pm to 4:00 pm

PRESENTLY ZONED/POSTED 30/35 MPH (CHANGE) 0.78 mile

35 MPH Beginning at point 0.64 mile east of the US 77 (Wentz Street)

& SH 33 junction, extending easterly 0.39 mile to a point 1.03 miles east of the US 77 (Wentz Street) & SH 33 junction

PRESENTLY ZONED/POSTED 35 MPH (NO CHANGE) 0.39 mile

45 MPH Beginning at a point 1.03 miles east of the US 77 (Wentz Street)

& SH 33 junction, extending easterly 1.12 miles to a point

0.21 mile north of the SH 33 & SH 105 junction

PRESENTLY ZONED 35/45 MPH

PRESENTLY POSTED 45 MPH (ZONING CHANGE) 1.12 miles

TOTAL LENGTH ZONED FOR SH 33 17.07 miles

2. Along SH 105 in Logan County

Length

50 MPH Beginning at the SH 33 & SH 105 junction, extending

easterly 2.35 miles to a point 0.11 mile east of

Post Road

PRESENTLY ZONED 55 MPH

PRESENTLY POSTED 55/65 MPH (CHANGE) 2.35 miles

60 MPH Beginning at a point 0.11 mile east of Post Road,

extending easterly 6.39 miles to a point 0.50 mile east of CR N3230 Road (Indian Meridian Road)

PRESENTLY NOT ZONED

PRESENTLY POSTED 65 MPH (ZONING CHANGE) 6.39 miles

65 MPH Beginning at a point 0.50 mile east of CR N3230 Road

(Indian Meridian Road), extending easterly 5.43 miles

to the Logan Lincoln County Line

PRESENTLY NOT ZONED

PRESENTLY POSTED 65 MPH (ZONING CHANGE) 5.43 miles

TOTAL LENGTH ZONED FOR SH 105 14.17 miles

3. Along US 60 in the Town of Lahoma, Garfield County

<u>Length</u>

35 MPH Beginning at a point 0.70 mile east of the Major/Garfield

County Line, extending easterly 0.40 mile to a point 0.11 mile

east of CR N2760 Rd. (Stable Road)

25 MPH SCHOOL ZONE (0.15 mile)

(School)

Beginning at a point 0.80 mile east of the Major/ Garfield County Line, extending easterly 0.15 mile to a point 0.04 mile west of CR N2760 Rd. (Stable Road)

Effective only on regular school days,

from 7:15 am to 8:15 am and from 3:20 pm to 4:20 pm

PRESENTLY ZONED/POSTED 35 MPH (NO CHANGE)

0.40 mile

TOTAL LENGTH ZONED FOR US 60

B. Town of Geronimo, Comanche County - Commissioner District VII

Along SH 281A		<u>Length</u>
45 MPH	Beginning at the US 281 & SH 281A junction, extending easterly 0.60 mile to a point 0.60 mile east of the US 281 & SH 281A junction PRESENTLY ZONED/POSTED 45/55 MPH (CHANGE)	0.60 mile
35 MPH	Beginning at a point 0.60 mile east of the US 281 & SH 281A junction, extending easterly 0.20 mile to a point 0.80 mile east of the US 281 & SH 281A junction PRESENTLY ZONED/POSTED 35 MPH (ZONING CHANGE)	0.20 mile
25 MPH	Beginning at a point 0.80 mile east of the US 281 & SH 281A junction, extending easterly 0.20 mile to a point 1.00 mile east of the US 281 & SH 281A junction (Broadway Avenue) PRESENTLY ZONED/POSTED 35/25 MPH (CHANGE)	0.20 mile
	TOTAL ADDROVIMATE LENGTH ZONED	4.00 mile
	TOTAL APPROXIMATE LENGTH ZONED	1.00 mile

C. Town of Dickson, Carter County - Commissioner District VII

	<u>Lengtn</u>
Beginning at the US 177 & SH 199 junction, extending northerly 0.31 mile to a point 0.31 mile north of the US 177 & SH 199 junction PRESENTLY ZONED/POSTED 45 MPH (NO CHANGE)	0.31 mile
Beginning at a point 0.31 mile north of the US 177 & SH 199 junction, extending northerly 0.37 mile to a point 0.68 mile north of the US 177 & SH 199 junction PRESENTLY ZONED 55 MPH PRESENTLY POSTED 55, 65 MPH (CHANGE)	0.37 mile
	northerly 0.31 mile to a point 0.31 mile north of the US 177 & SH 199 junction PRESENTLY ZONED/POSTED 45 MPH (NO CHANGE) Beginning at a point 0.31 mile north of the US 177 & SH 199 junction, extending northerly 0.37 mile to a point 0.68 mile north of the US 177 & SH 199 junction

60 MPH

Beginning at a point 0.68 mile north of the US 177 & SH 199 junction, extending northerly 0.75 mile to a point

1.43 miles north of the US 177 & SH 199 junction

PRESENTLY NOT ZONED

PRESENTLY POSTED 65 MPH (CHANGE)

0.75 mile

65 MPH

Beginning at a point 1.43 miles north of the US 177 & SH 199 junction, extending northerly 8.97 miles to the

Carter & Murray County Line PRESENTLY NOT ZONED

PRESENTLY POSTED 65 MPH (ZONING CHANGE)

8.97 mile

TOTAL APPROXIMATE LENGTH ZONED

10,40 miles

Engineering studies have been conducted at all locations in accordance with current Department of Transportation Rules, Regulations, and Policies.

Commission Approval is Recommended

Commission Action

AGENDA ITEM NO.: 93(a)

SUBJECT: Land Sale, District IV, 00095(05), Part of Parcel 4,

Section 30, T11N, R4W, Oklahoma County.

LOCATION: Located along the south side of SH-152 at the intersection of

SW 74th Street in Oklahoma City.

In 1998, the Oklahoma Department of Transportation acquired in fee as a partial taking of 12.15 acres of right-of-way on the above referenced project.

The Department received a request from Michael Blackwell, asking the Department to dispose of any excess portion of Parcel 4 on the above-referenced project. Michael Blackwell is requesting the property to incorporate into his abutting property. The Department has determined that 1.39 acres of Parcel 4 is surplus to the Department's needs.

Bid packets were prepared and sent out with the minimum bid based on the current fair market value of \$34,000.00 for the 1.39 acre property. On July 16, 2020 the Department received and opened two (2) bids. The Department accepted the high bid of \$51,313.13 for the 1.39 acres from Michael & Brigette Blackwell.



LOCATION MAP SH-152 / 00095(05) / Oklahoma County

SUBJECT PROPERTY: Size of Property: Bid:

Pt. of Parcel 4 1.39 acres \$51,313.13



AGENDA ITEM NO.: 93(b)

SUBJECT: Land Sale, District V, SAP-636(2), Part of Parcel 2,

Part of the NE/4 NW/4, Section 22, T2N, R20W,

Jackson County

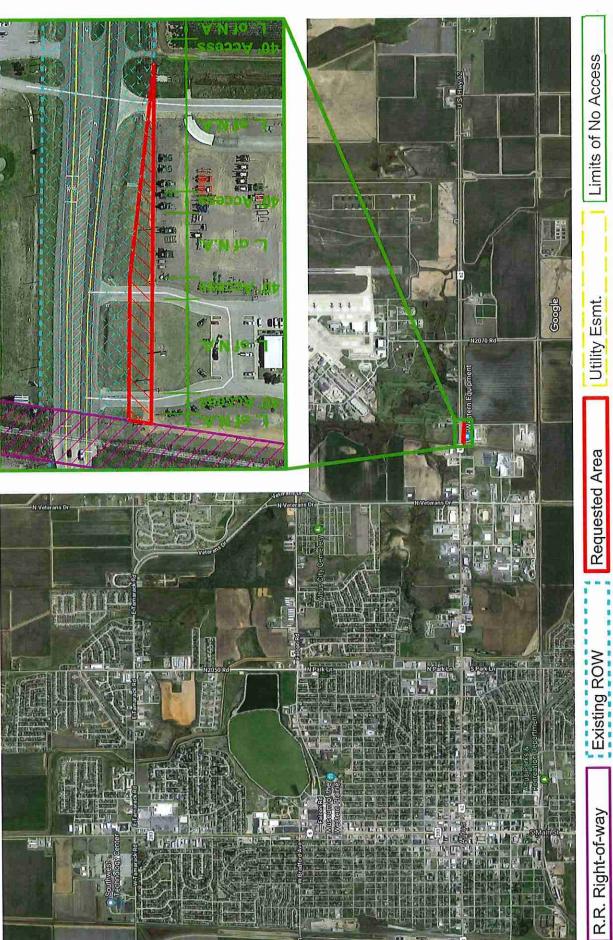
LOCATION: Located on the south side of US-62, approximately 0.42

miles east of N. Veterans Dr. in Altus.

In 1964, the Oklahoma Department of Transportation acquired by easement as a partial taking of 1.42 acres of right-of-way and access rights on the above referenced project for the construction of US-62.

The Department received a request from Western Equipment asking the Department to dispose of any portion of Parcel 2 on the above-referenced project. Western Equipment is requesting the property to incorporate into their abutting property. The Department has now determined that 0.50 acres of Parcel 2 is surplus to the Department's needs. The Department will retain the existing access rights to the abutting US-62.

Western Equipment has accepted the Department's individual offer for the 0.50 acre property based on the current fair market value of \$5,600.00.



Limits of No Access

SAP-636(2) / US-62 / Jackson County **LOCATION MAP**

SUBJECT PROPERTY: Surplus Land: Bid:

0.50 acres \$5,600.00 Part of Parcel 2

AGENDA ITEM NO.: 93(c)

SUBJECT: Land Sale, District VI, 20839(09), Part of Parcels 23 & 24,

Part of Lots 8 – 12, Block 17, Original Townsite of South

Tyrone, Texas County.

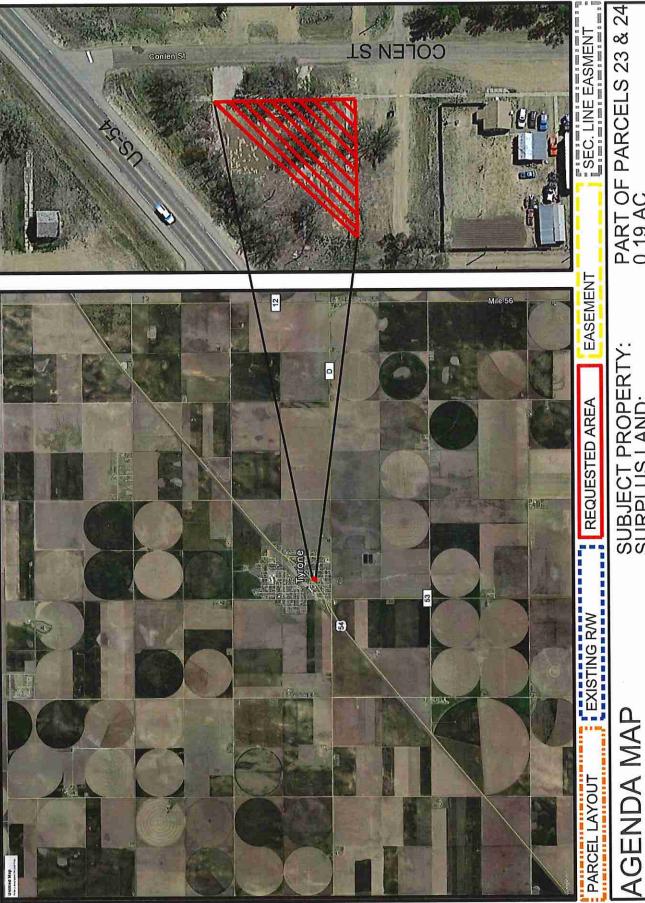
LOCATION: Located along the south side of US-54 at the SW intersection

with Colen Street in Tyrone.

In 2014 & 2015, the Oklahoma Department of Transportation acquired in fee as total takings of 0.38 acres of right-of-way on the above referenced project.

The Department received a request from Frank Rogers, asking the Department to dispose of any excess portions of Parcels 23 & 24 on the above-referenced project. Frank Rogers is requesting the property to incorporate into his abutting property. The Department has determined that 0.19 acres of Parcels 23 & 24 is surplus to the Department's needs.

Bid packets were prepared and sent out with the minimum bid based on the current fair market value of \$3,850.00 for the 0.19 acre property. On July 16, 2020 the Department received and opened one (1) bid. The Department accepted the high bid of \$4,000.00 for the 0.19 acres from Transcend Real Estate Investment Company, LLC.



PART OF PARCELS 23 & 24 0.19 AC \$4,000.00

SUBJECT PROPERTY: SURPLUS LAND: ' BID:

20839(09) / US-54 / TEXAS COUNTY

AGENDA ITEM NO.:

93(d)

SUBJECT:

Land Sale, District VI, 20839(09), Part of Parcel 26,

Part of Lots 7 – 12, Block 25, Original Townsite of South

Tyrone, Texas County.

LOCATION:

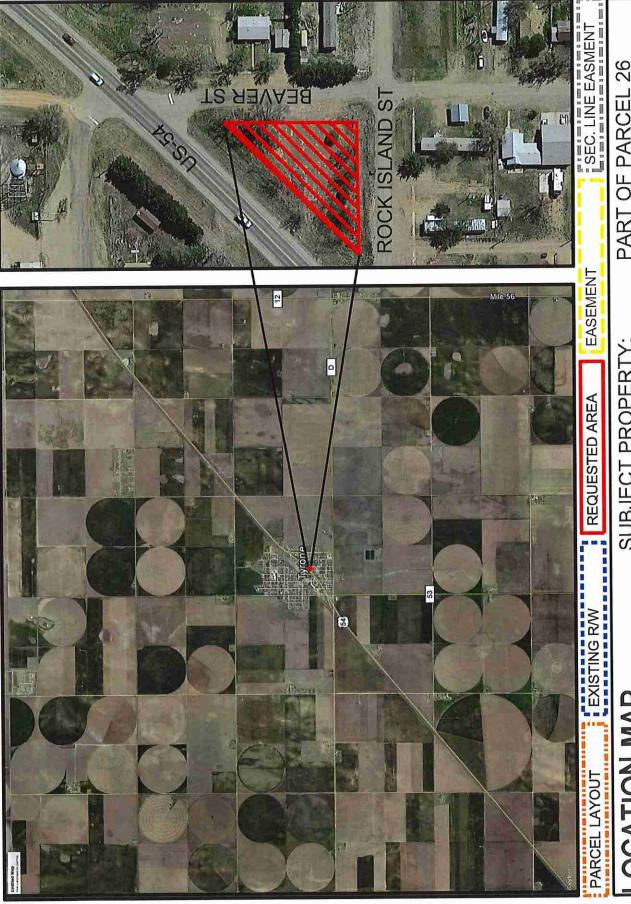
Located along the south side of US-54 at the SW intersection

with Colen Street in Tyrone.

In 2015, the Oklahoma Department of Transportation acquired in fee as a total taking of 0.27 acres of right-of-way on the above referenced project.

The Department received a request from Frank Rogers, asking the Department to dispose of any excess portion of Parcel 26 on the above-referenced project. Frank Rogers is requesting the property to incorporate into his abutting property. The Department has determined that 0.11 acres of Parcel 26 is surplus to the Department's needs.

Bid packets were prepared and sent out with the minimum bid based on the current fair market value of \$1,225.00 for the 0.11 acre property. On July 16, 2020 the Department received and opened one (1) bid. The Department accepted the high bid of \$1,300.00 for the 0.11 acres from Transcend Real Estate Investment Company, LLC.



PART OF PARCEL 26 0.11 AC \$1,300.00

LOCATION MAP SURPLUS LAND: 20839(09) / US-54 / TEXAS COUNTY PURCHASE VALUE:

AGENDA ITEM NO.:

93(e)

SUBJECT:

Land Sale, District VI, 27732(04), Part of Parcel 1,

Section 34, T23N, R20W, Woodward County.

LOCATION:

Located along the south side of US-412 at the SW

intersection with CR-2070 east of Woodward.

In 2010, the Oklahoma Department of Transportation acquired in fee, 15.00 acres of property for the construction of the Woodward County Residency. The property was not used for the residency and is now excess.

The Department received a request from Benjamin Williams asking the Department to sell 2.50 acres to construct a pipeline and expand their business on the above-referenced project. The Department has determined that 2.50 acres of Parcel 1 is surplus to the Department's needs.

Bid packets were prepared and sent out with the minimum bid based on the current fair market value of \$18,749.00 for the 2.50 acre property. On July 16, 2020 the Department received and opened one (1) bid. The Department accepted the high bid of \$20,001.00 for the 2.50 acres from Woodward Iodine Corporation.



SUBJECT PROPERTY: Size of Property: Bid:

Pt. of Parcel 1 2.50 acres \$20,001.00

OKLAHOMA
Transportation

LOCATION MAP US-412 / 27732(04) / Woodward County

AGENDA ITEM NO.: 93(f)

SUBJECT: Land Sale, District VIII, SAP-102(4), Part of Parcel 17,

Part of Lot 5, Block 2, Original Townsite of Kellyville,

Creek County

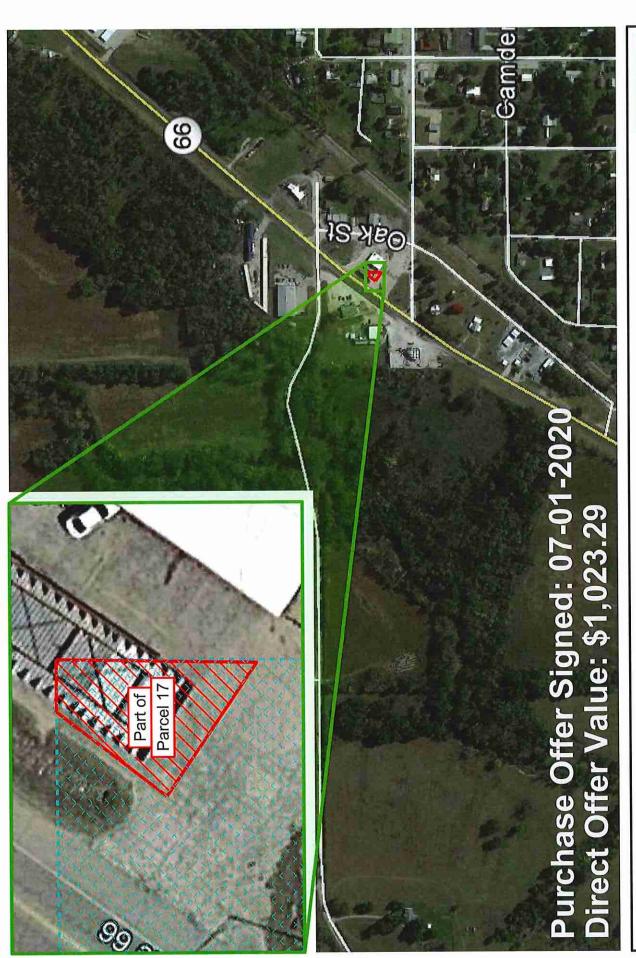
LOCATION: Located along the south side of SH-66 at the NE intersection

with Buffalo Street in Kellyville.

In 1954, the Oklahoma Department of Transportation acquired by easement as a partial taking of 0.72 acres of right-of-way on the above referenced project for the construction of SH-66.

The Department received a request from Eagle Fuels, Inc. asking the Department to dispose of any portion of Parcel 17 on the above-referenced project. Eagle Fuels, Inc. is requesting the property to incorporate into their abutting property. The Department has now determined that 0.03 acres of Parcel 17 is surplus to the Department's needs.

Eagle Fuels, Inc. has accepted the Department's individual offer for the 0.03 acre property based on the current fair market value of \$1,023.29.





Creek County | SH-66 | SAP-102(4)





AGENDA ITEM NO.:

93(g)

SUBJECT:

Land Sale, District VIII, SAP-102(4), Part of Parcel 18, Part of Lot 1, Block 2, Original Townsite of Kellyville,

Creek County

LOCATION:

Located along the south side of SH-66 at the SE intersection

with Allen Street in Kellyville.

In 1954, the Oklahoma Department of Transportation acquired in fee as a total taking of 0.67 acres of right-of-way on the above referenced project for the construction of SH-66.

The Department received a request from Eagle Fuels, Inc. asking the Department to dispose of any portion of Parcel 18 on the above-referenced project. Eagle Fuels, Inc. is requesting the property to incorporate into their abutting property. The Department has now determined that 0.10 acres of Parcel 18 is surplus to the Department's needs.

Bid packets were prepared and sent out with the minimum bid based on the current fair market value of \$1,237.50 for the 0.10 acre property. On July 16, 2020 the Department received and opened two (2) bids. The Department accepted the high bid of \$4,500.00 for the 0.10 acres from Eagle Fuels, Inc.





Creek County | SH-66 | SAP-102(4)

OKLAHOMA Transportation







FOR PRESENTATION AT COMMISSION MEETING OF AUGUST 3, 2020

AGENDA ITEM NO:

94

SUBJECT:

Rural Interstate Speed Zone Revisions

a) Various Locations Statewide, Interstate Highway 35 - Commissioner Districts III, IV & VII

Along IH 35		<u>Length</u>
75 MPH	Beginning at the Texas State Line, extending northerly 90.2 miles to a point 0.75 miles south of the SH 74 underpass near Purcell in McClain County. PRESENTLY POSTED 70 MPH (CHANGE)	90.2 Miles
70 MPH	Beginning at a point 0.75 miles south of the SH 74 underpass near Purcell in McClain County, extending northerly 13.8 miles to a point 0.70 miles south of the SH 74 underpass near Goldsby. PRESENTLY POSTED 70 MPH (ZONE CLARIFICATION ONLY)	13.8 Miles
75 MPH	Beginning at a point 0.60 miles north of the Oklahoma / Logan County Line, extending northerly 88.6 miles to the Kansas State Line. PRESENTLY POSTED 70 MPH (CHANGE)	88.6 Miles
	RURAL IH 35 TOTAL LENGTH ZONED 75 MPH	======= 178.8 Miles
	RURAL IH 35 TOTAL LENGTH ZONED 70 MPH	13.8 Miles

Engineering studies were completed for these locations in accordance with current Department of Transportation Rules, Regulations, and Policies.

b) Various Locations Statewide, Interstate Highway 40 - Commissioner Districts I, III, IV, V & VII

Along IH 40		<u>Length</u>
75 MPH	Beginning at the Texas State Line, extending easterly 32 miles to a point 0.90 miles west of the SH 34 overpass west of Elk City in Beckham County. PRESENTLY POSTED 70 MPH (CHANGE)	32.0 Miles
70 MPH	Beginning at a point 0.90 miles west of the SH 34 overpass west of Elk City, extending easterly 10.3 miles to a point 0.40 miles east of the Beckham / Washita County Line. PRESENTLY POSTED 70 MPH (ZONE CLARIFICATION ONLY)	10.3 Miles
75 MPH	Beginning at a point 0.40 miles east of the Beckham / Washita County Line, extending easterly 22.1 miles to a point 1.82 miles west of the US 183 underpass in Clinton. PRESENTLY POSTED 70 MPH (CHANGE)	22.1 Miles

70 MPH	Beginning at a point 1.82 miles west of the US 183 underpass in Clinton, extending easterly 20.5 miles to a point 1.26 miles west of the Custer / Caddo County Line. PRESENTLY POSTED 70 MPH (ZONE CLARIFICATION ONLY)	20.5 Miles
75 MPH	Beginning at a point 1.26 miles west of the Custer / Caddo County Line, extending easterly 50.1 miles to a point 0.27 miles east of the Frisco Road underpass near Yukon. PRESENTLY POSTED 70 MPH (CHANGE)	50.1 Miles
70 MPH	Beginning at the Oklahoma / Pottawatomie County Line, extending easterly 13.7 miles to a point 0.58 miles east of the SH 18 overpass near Shawnee. PRESENTLY POSTED 70 MPH (ZONE CLARIFICATION ONLY)	13.7 Miles
75 MPH	Beginning a point 0.58 miles east of the SH18 overpass near Shawnee, extending easterly 115.7 miles to a point 0.70 miles west of the CR 4570 (Dwight Mission Rd) overpass west of Sallisaw. PRESENTLY POSTED 70 MPH (CHANGE)	115.7 Miles
70 MPH	Beginning a point 0.70 miles west of the CR 4570 (Dwight Mission Rd) overpass west of Sallisaw to the Arkansas State Line. PRESENTLY POSTED 70 MPH (ZONE CLARIFICATION ONLY)	28.3 Miles
	RURAL IH 40 TOTAL LENGTH ZONED 75 MPH RURAL IH 40 TOTAL LENGTH ZONED 70 MPH	219.9 Miles 72.8 Miles

Engineering studies were completed for these locations in accordance with current Department of Transportation Rules, Regulations, and Policies.

Commission Approval is Recommended

FOR PRESENTATION AT THE COMMISSION MEETING ON AUGUST 3, 2020

AGENDA ITEM NO: 95

- -

SUBJECT:

Programming Item

Pottawatomie County, Commission District III

The Department requests approval to program a project to repair vehicle impact damage to a bridge on I-40 EB over US-177 SB, located 8.1 miles east of the Oklahoma County line in Pottawatomie County. The estimated cost of the project is \$45,000 using state-aid funds. This project can be ready for a November 2020 letting. The party responsible for the damage is unknown.

APPROVAL IS RECOMMENDED

FOR PRESENTATION AT THE COMMISSION MEETING ON AUGUST 3, 2020

AGENDA ITEM NO: 96

SUBJECT: Engineering Contracts

a) Payne County – Commission District IV (CI-2146)

The Department has selected Freese & Nichols, Inc. to prepare construction plans for SH-18: from SH-33, extending north 2 miles to E690. Services to include environmental, geotechnical investigations, preliminary and final design and will culminate in the submittal of plans, specifications and estimates, (PS&E).

CI-2146

Freese & Nichols, Inc.

Total Not to Exceed Amount

\$915,909.00

Project JP-33365(04) is included in the 8 year construction work plan with a scheduled let date in FFY 2025. The total estimate for construction for this project is \$2,500,000.00.

b) Greer County - Commission District V (CI-2200)

The Department has selected CP&Y, Inc. to prepare construction plans for SH-6, northbound lanes beginning 1.0 mile north of SH-9 and extending north 4.0 miles. Services to include survey, environmental, geotechnical investigations, pavement design, preliminary and final design and will culminate in the submittal of plans, specifications and estimates, (PS&E).

CI-2200

CP&Y, Inc.

Total Not to Exceed Amount

\$592,700.00

Project JP-31100(04) is included in the 8 year construction work plan with a scheduled let date in FFY 2023. The total estimate for construction for this project is \$2,411,728.00.

APPROVAL IS RECOMMENDED

FOR PRESENTATION AT THE COMMISSION MEETING ON AUGUST 3, 2020

AGENDA ITEM NO: 97

SUBJECT: Engineering Contract Supplements

a) Statewide – All Districts – On-Demand Traffic Engineering (EC-2059A, Supplement 2)

The Department previously selected two (2) consulting firms to provide On-Demand Traffic Engineering Services.

EC-2059A

Freese and Nichols, Inc.

The total aggregate increase for this supplement contract is \$250,000.00

The aggregate not to exceed amount for these two (2) contracts is \$750,000.00 and will be task driven for the on-call services and agreed upon by the Consulting Firm and Department as needed.

b) Cherokee County - Commission District I (EC-1369, Supplement 9)

The Department previously authorized Garver, LLC to perform preliminary engineering and to prepare final design plans for SH-82: from SH-51 Spur extending north and west to town of Gideon. This supplement is for additional engineering to develop final construction plans.

FC-1369

Garver, LLC

Supplement Not to Exceed Amount

\$280,550.00

This brings the total engineering contract cost, including this supplement to \$3,106,050.00

JP-27101(04)(09) is included in the 8 year construction work plan with a scheduled let date in FFY 2022. Total estimate for construction of the project is \$35,956,370.00.

c) Wagoner County - Commission District I (EC-1916, Supplement 2)

The Department previously authorized Professional Engineering Consultants, P.A. to perform preliminary engineering and to prepare final design plans for US-69 bridges over UP R.R. (northbound) 0.7 miles & 1.5 miles north of SH-51 junction. This supplement is for additional engineering to develop final construction plans.

EC-1916

Professional Engineering Consultants, P.A.

Supplement Not to Exceed Amount

\$66,720.00

This brings the total engineering contract cost, including this supplement to \$652,370.00.

JP-31209(04) is included in the 8 year construction work plan with a scheduled let date in FFY 2023. Total estimate for construction of the project is \$6,675,000.00.

Change Orders with Cumulative Total of \$75,000 or Less (Information Only)

AUGUST 03, 2020 Commission Meeting

ITEM	COUNTY	PROJECT NUMBER	FED OVER	CONTRACT	JPN	CHANGE ORDER	UNDER/ OVER RUN
98A	ATOKA	NHPP-013N(174)PM		190275	3041104	001	\$34,860.00
98B	ATOKA	NHPP-013N(181)3P		200095	3425404	002	\$4,950.00
98C	CHOCTAW	SSR-212N(046)SR / SSR-022N(221)SR		200056	3394404	001	\$53,658.10
98D	CIMARRON	CIRB-213C(024)RB		190034	2482608	004	\$24,802.98
98E	CLEVELAND	MC-3500(090)MD		200186	3476004	001	\$0.00
98F	COMANCHE	STP-216F(082)PM		190196	2878205	003	\$38,093.89
98G	CRAIG	STP-218C(059)SS		170344	2906804	002	\$4,469.09
98H	GARVIN	SBR-125N(201)SB		190352	2818404	002	\$24,325.56
981	MARSHALL	CIRB-248D(039)RB		190290	2998504	002	\$58,604.54
98J	MCINTOSH	STP-246C(030)CI		170374	2937404	003	\$247.50
98K	MURRAY	HSIPG-243F(033)TR		190320	3414404	001	\$6,933.84
98L	MUSKOGEE	CIRB-251C(095)RB		190119	2938304	002	\$39,563.40
98M	NOBLE	CIRB-252D(019)RB		180227	2986704	002	\$1,650.00
98N	OKLAHOMA	STP-255D(499)CO		190250	3259104	003	\$9,788.22
98O	OKMULGEE	NHPP-256N(034)PM / HSIPG-256N(041)PM		190020	2896704	006	-\$8.00
98P	OKMULGEE	TAP-256D(043)TP		180140	3299104	001	\$22,188.00
98Q	OTTAWA	CIRB-258D(051)RB		190056	3070904	001	\$21,459.00
98R	OTTAWA	CIRB-258D(051)RB		190056	3070904	002	\$7,080.00
98S	PAYNE	E-SAP-3500(088)ES		190392	3459604	002	\$11,131.74
98T	PITTSBURG	SSP-013N(176)PM		190370	3432904	001	-\$12,648.68
98U	PUSHMATAHA	STP-264B(062)PM / STP-264C(063)PM		190264	2883504	001	\$2,967.40
98V	ROGERS	STP-266B(072)IG		190328	3331404	002	\$46,273.60
98W	STEPHENS	HSIPG-269N(050)AD		190298	3293904	001	\$26,546.17
98X	TULSA	SBR-272N(292)SB		200036	3060404	001	-\$1.44
98Y	TULSA	STP-272B(266)PM		190335	3188504	002	\$2,250.00
98Z	TULSA	HSIPG-272F(180)TR		180071	3262604	100	\$3,359.82
98AA	WAGONER	NHPP-273N(053)3P / SSR-273N(054)SR	О	200130	3279104	001	\$37,879.20

27

Change Orders with Cumulative Total of \$75,000 or Less (Information Only) August 03, 2020 Commission Meeting

Project	NHPP-013N(174)PM	IPP-013N(174)PM			Jul. 01, 2020	AGENDA ITEM	
Number:	Controlled to the Control of the Control of the Controlled to the			Contract ID:	190275	98A	
Contractor:	DUIT CONSTRUCTION	UIT CONSTRUCTION COMPANY, INC.			30411(04)	7011	
		Highway No.: US-69				59	
Designer:	OKLA. DEPT. OF TRANSPORTATION			Div. / County.:	02 / ATOKA		
Description:		GRADE, DRAIN, AND SURFACE US-69: FROM 0.4 MILES NORTH OF THE SH-22 JUNCTION, EXTEND NORTH NEAR CADDO. PROJECT LENGTH = 6.609 MILES					
Contract Amount:	\$19,290,546.42	Funds Available: \$19,325,406.42 Funds Paid(%):			22%		
Change Order	1	Original Time Used:		23%	Revised Time Used:	23%	

Change Order No. 1 approves a supplemental agreement and an additional appropriation in the amount of \$34,860.00.

Engineering: This change provides payment for the tack coat pay item required to complete the project as specified due to this pay item being inadvertently omitted from the plans; for the utilization of the concrete pipe pay item in lieu of the corrugated steel pipe pay item due to the incorrect pay item being included in the plans; and for the police traffic surveillance pay item required to ensure the safety of the contractor personnel and the traveling public due to excessive volume and speed of traffic throughout this project.

NEW ITEMS			\$39,035.00
Tack Coat	3,500.00 GAL	\$3.85 /GAL	\$13,475.00
30" R.C. Pipe Class III	100.00 LF	\$117.60 /LF	\$11,760.00
Traffic Surveillance, OHP (Non-Bid)	200.00 HOUR	\$69.00 /HOUR	\$13,800.00
UNDERRUN ITEM			-\$4,175.00
30" Corr. Galv. Steel Pipe	-100.00 LF	\$41.75 /LF	-\$4,175.00

		CI	HANGE ORDER ACT	IONS		
CHANGE ORDER NO.	(+) Overrun (-) Underrun Amount (S)	%	Appropriated Amount (S)	%	Supplemental Agreement Amount(S)	0/0
1	\$34,860.00	0.18%	\$34,860.00	0.18%	\$25,235.00	0.13%
TOTAL	\$34,860.00	0.18%	\$34,860.00	0.18%	\$25,235.00	0.13%

Project	NHPP-013N(181)3P			CO APPROVAL:	Jul. 07, 2020	AGENDA ITEM		
Number:				Contract ID:	200095	98B		
Contractor:	OVERLAND CORPORATION Jo		Job Piece No.:	34254(04)	70 D			
	н		Highway No.:	US-69 NB				
Designer:	OKLA. DEPT. OF TRANSPORTATION			Div. / County.:	02 / ATOKA			
Description:		RESURFACE (ASPHALT) US-69 NB: FROM 5.3 MILES NORTH OF THE BRYAN COUNTY LINE, EXTEND NORTH NEAR CANEY. PROJECT LENGTH = 6.70 MILES						
Contract Amount:	\$1,196,715.50	Funds Available:	\$	1,201,665.50	Funds Paid(%):	0%		
Change Order	2	Original Time Used:		0%	Revised Time Used:	0%		

Change Order No. 2 approves a supplemental agreement and an additional appropriation in the amount of \$4,950.00.

Site Requirement: This change provides payment for the multi-polymer traffic stripe pay item required to paint arrows in the turn bays throughout the project due to this work being inadvertently omitted from the plans.

NEW ITEM						\$4,950.00
Traffic Stripe (M	(ulti-Poly.) (Arrows)		30.0	0 EA	\$165.00 /EA	\$4,950.0
		CH	HANGE ORDER ACT	IONS		السلاماولي
CHANGE ORDER NO.	(+) Overrun (-) Underrun Amount (S)	%	Appropriated Amount (S)	%	Supplemental Agreement Amount(S)	%
1	\$0.00	0.00%	\$0.00	0.00%	\$0.00	0.00%
2	\$4,950.00	0.41%	\$4,950.00	0.41%	\$4,950.00	0.41%

\$4,950.00

0.41%

\$4,950.00

TOTAL

0.41%

\$4,950.00

0.41%

Project	SSR-212N(046)SR / SSR-022N(221)SR			CO APPROVAL:	Jul. 09, 2020	AGENDA ITEM			
Number:			į,	Contract ID:	200056	98C			
Contractor:	THE CUMMINS CONSTRUCTION CO., INC.			Job Piece No.:	33944(04)	300			
			Highway No.:	US-	70				
Designer:	OKLA. DEPT. OF TRANSPORTATION			Div. / County.:	02 / CHOCTAW				
Description:	RESURFACE (ASPHA US-70B, FROM THE I LENGTH = 8.390 MIL	RESURFACE (ASPHALT) US-70/US-70B: US-70, FROM 0.1 MI WEST OF US-271B EXT EAST. US-70B, FROM THE INDIAN NATION TURNPIKE EXT EAST NEAR HUGO. PROJECT LENGTH = 8 390 MILES							
Contract Amount:	\$3,218,681.82	Funds Available:	\$3	3,272,339.92	Funds Paid(%):	39%			
Change Order	1	Original Time Used:	3	47%	Revised Time Used:	47%			

Change Order No. 1 approves an additional appropriation in the amount of \$53,658.10.

Site Requirement: This change provides payment for the overrun of the asphalt surfacing pay item required to construct two left hand turn lanes and to provide a smooth transition at the beginning and end of the project.

OVERRUN ITE	ž M					\$53,658.10
Superpave, Type	S4 (PG 76-28 OK)		602.9	00 TON	\$89.00 /TON	\$53,658.10
		CH	IANGE ORDER ACT	IONS		
CHANGE ORDER NO.	(+) Overrun (-) Underrun Amount (S)	%	Appropriated Amount (S)	%	Supplemental Agreement Amount(S)	%
11	\$53,658.10	1.67%	\$53,658.10	1.67%	\$0.00	0.00%
TOTAL	\$53,658.10	1.67%	\$53,658.10	1.67%	\$0.00	0.00%

Project	CIRB-213C(024)RB	CIRB-213C(024)RB			Jul. 13, 2020	AGENDA ITEM		
Number:				Contract ID:	190034	98D		
Contractor :	J & R SAND COMPAN	& R SAND COMPANY, INC.		Job Piece No.:	24826(08)	702		
				Highway No.:	COUNTY ROA	DS (EW-35/		
Designer:	MKEC ENGINEERING CONSULTANTS			Div. / County.:	06 / CIMARRON			
Description:	JUNCTION EXTEND	GRADE, DRAIN, AND SURFACE COUNTY ROADS (EW-35/NS-53): EW-35, FROM THE NS-53 IUNCTION EXTEND EAST. NS-53, FROM THE TEXAS STATE LINE EXTEND NORTH. PROJECT LENGTH = 3.371 MILES						
Contract Amount:	\$2,999,125.73	Funds Available:	\$	2,999,125.73	Funds Paid(%):	84%		
Change Order	4	Original Time Used:		89%	Revised Time Used:	89%		

Change Order No. 4 approves a supplemental agreement in the amount of \$24,802.98.

Site Requirement: This change provides for the unrecoverable expenses and lost overhead incurred by the contractor due to the significant underrun of the silt fence and solid slab sodding pay items. No additional appropriations are required to fund this change due to the underrun of these two items as documented on Change Order No. 3, the original final quantity change order.

NEW ITEMS			\$24,802.98
Temporary Silt Fence (Lost Overhead)	18,658.00 LF	\$0.50 /LF	\$9,291.68
Solid Slab Sodding (Lost Overhead)	22,159.00 SY	\$0.70 /SY	\$15,511.30

CHANGE ORDER NO.	(+) Overrun (-) Underrun Amount (S)	%	Appropriated Amount (S)	%	Supplemental Agreement Amount(S)	%
1	-\$40,119.84	-1.34%	\$0.00	0.00%	\$0.00	0.00%
2	\$0.00	0.00%	\$0.00	0.00%	\$0.00	0.00%
3	-\$456,784.61	-15.23%	\$0.00	0.00%	\$0.00	0.00%
4	\$24,802.98	0.83%	\$0.00	0.00%	\$24,802.98	0.83%
TOTAL	-\$472,101.47	-15.74%	\$0.00	0.00%	\$24,802.98	0.83%

Project	MC-3500(090)MD		CO APPROVAL:	Jul. 07, 2020	AGENDA ITEM			
Number:			Contract ID:	200186	98E			
Contractor:	HASKELL LEMON CO	NSTRUCTION CO.	Job Piece No.:	34760(04)	702			
in the second			Highway No.:	I-35 (NB LAN	IES ONLY)			
Designer:	OKLA. DEPT. OF TRA	NSPORTATION	Div. / County.:	03 / CLEV	ELAND			
Description:		RESURFACE (ASPHALT AND UTBWC) I-35 (NB LANES ONLY): FROM 0.5 MILES SOUTH OF THE US-77 JUNCTION, EXTEND NORTH IN NORMAN. PROJECT LENGTH = 0.530 MILE						
Contract Amount:	\$247,891.75	Funds Available:	\$247,891.75	Funds Paid(%):	0%			
Change Order	1	Original Time Used:	0%	Revised Time Used:	0%			

Change Order No. 1 approves a supplemental agreement resulting in no additional cost to the contract.

Site Requirement: This change provides for the utilization of thermoplastic traffic stripe required to provide permanent delineation throughout this project in lieu of the multi-polymer traffic stripe specified due to the desire to place the striping immediately after laying down the asphalt.

NEW ITEM			\$8,395.00
Traffic Stripe (Plastic) (6" Wide)	8,395.00 LF	\$1.00 /LF	\$8,395.00
UNDERRUN ITEM			-\$8,395.00
Traffic Stripe (Multi-Poly.) (6" Wide)	-8,395.00 LF	\$1.00 /LF	-\$8,395.00

	CHANGE ORDER ACTIONS								
CHANGE ORDER NO.	(+) Overrun (-) Underrun Amount (S)	%	Appropriated Amount (S)	%	Supplemental Agreement Amount(S)	%			
1	\$0.00	0.00%	\$0.00	0.00%	\$0.00	0.00%			
TOTAL	\$0.00	0.00%	\$0.00	0.00%	\$0.00	0.00%			

Project	STP-216F(082)PM		CO APPROVAL	Jul. 02, 2020	AGENDA ITEM
Number:	N .		Contract ID:	190196	98F
Contractor:	B & B CONSTRUCTION	3 & B CONSTRUCTION SERVICE J.T., INC.		28782(05)	701
			Highway No.:	I-4	4
Designer:	OKLA. DEPT. OF TRA	ANSPORTATION	Div. / County.:	07 / COM.	ANCHE
Description:		. I-44: OVER BISHOP RC AWTON. PROJECT LEN		LES SOUTH OF THE S	БН-7
Contract Amount:	\$580,755.45	Funds Available:	\$629,140.32	Funds Paid(%):	94%
Change Order	3	Original Time Used:	92%	Revised Time Used:	83%

Change Order No. 3 approves an additional appropriation in the amount of \$38,093.90.

Site Requirement: This change provides payment for the overrun of the Class B bridge deck repair pay items required to repair the existing bridge deck as planned due to discovering during construction that the deck was more deteriorated than expected. This change imposes a unit price reduction for the Class B bridge deck repair pay items due to the significant overrun of this major item of work.

NEW ITEMS			-\$672.71
Class B Bridge Deck Repair (Unit Price Reduction)(Bridge A)	7.55 SY	-\$20.25 /SY	-\$152.89
Class B Bridge Deck Repair (Unit Price Reduction)(Bridge B)	25.67 SY	-\$20.25 /SY	-\$519.82
OVERRUN ITEMS			\$38,766.60
Class B Bridge Deck Repair (Bridge A)	32.55 SY	\$405.00 /SY	\$13,182.75
Class B Bridge Deck Repair (Bridge B)	63.17 SY	\$405.00 /SY	\$25,583.85

	CHANGE ORDER ACTIONS										
CHANGE ORDER NO.	(+) Overrun (-) Underrun Amount (S)	%	Appropriated Amount (S)	%	Supplemental Agreement Amount(S)	%					
1	\$0.00	0.00%	\$0.00	0.00%	\$0.00	0.00%					
2	\$10,290.97	1.77%	\$10,290.97	1.77%	\$10,290.97	1.77%					
3	\$38,093.89	6.56%	\$38,093.90	6.56%	\$0.00	0.00%					
TOTAL	\$48,384.86	8.33%	\$48,384.87	8.33%	\$10,290.97	1.77%					

Project	STP-218C(059)SS		CO APPROVAL:	Jul. 08, 2020	AGENDA ITEM	
Number:			Contract ID:	170344	98G	
Contractor :	B & B BRIDGE COMPANY, LLC		Job Piece No.:	29068(04)	703	
			Highway No.:	SH-	1-10	
Designer:	BENHAM DESIGN, L	LC.	Div. / County.:	08 / CRAIG		
Description:		OACHES SH-10: OVER E N NEAR WELCH. PROJ			IE	
Contract Amount:	\$2,077,439.04	Funds Available:	\$2,081,908.13	Funds Paid(%):	98%	
Change Order	2	Original Time Used:	95%	Revised Time Used:	95%	

Change Order No. 2 approves an additional appropriation in the amount of \$4,469.09.

Site Requirement: This change provides payment for the final estimate due to the overrun of the traffic bound surface course pay item. Additional quantities of this item were required to complete the shouldering operation for this project as specified due to an underestimation of the contract amount.

The cost of this change is partially offset by the underrun of other items of work.

OVERRUN ITEM	W		\$8,127.82
Traffic Bound Surface Course Type E	378.39 TON	\$21.48 /TON	\$8,127.82

		CH	HANGE ORDER ACT	IONS		
CHANGE ORDER NO.	(+) Overrun (-) Underrun Amount (S)	%	Appropriated Amount (S)	%	Supplemental Agreement Amount(S)	%
1	\$0.00	0.00%	\$0.00	0.00%	\$0.00	0.00%
2	\$4,469.09	0.22%	\$4,469.09	0.22%	\$0.00	0.00%
TOTAL	\$4,469.09	0.22%	\$4,469.09	0.22%	\$0.00	0.00%

Project	SBR-125N(201)SB		CO APPROVAL:	Jun. 24, 2020	AGENDA ITEM
Number:			Contract ID:	190352	98H
Contractor :		TRUCTION COMPANY,	Job Piece No.:	28184(04)	7011
	INC.		Highway No.:	I-35	
Designer:	GARVER & GARVE	R, INC.	Div. / County.:	03 / GARVIN	
Description:		ΓΑΤΙΟΝ I-35: OVER SH- LENGTH = 0.175 MILE	9, 6.6 MILES NORTH (OF SH-29 IN PAULS	
Contract Amount:	\$3,522,000.00	Funds Available:	\$3,579,445.56	Funds Paid(%):	26%
Change Order	2	Original Time Used:	30%	Revised Time Used:	30%

Change Order No. 2 approves a supplemental agreement and an additional appropriation in the amount of \$24,325.56.

Site Requirement: This change provides payment for the overrun of the smart workzone pay items required to ensure the safety of the traveling public due to a change in scope requiring remobilization of these items; for the additional work required to temporarily remove and reconnect the splices of the existing guardrail to ensure that the overlaps are aligned with the direction of the detour traffic; and for the additional work required to repair a concrete panel failure on the existing Crossover No. 3 due to heavy rainfall. This change provides for the value engineering proposal submitted by the contractor to utilize drilled shafts in lieu of H-piles under the sleeper slabs as planned, which will result in an estimated cost savings to the contract in the amount of \$15,754.00.

NEW ITEMS			\$66,785.56
Construction Miscellaneous (Emergency Concrete Patch)	1.00 LSUM	\$9,231.56 /LSUM	\$9,231.56
Drilled Shafts 24" Diameter	80.00 LF	\$177.45 /LF	\$14,196.00
Drilled Shafts 24" Diameter	80.00 LF	\$177.45 /LF	\$14,196.00
Construction Miscellaneous (VEP)	1.00 LSUM	\$7,877.00 /LSUM	\$7,877.00
Construction Miscellaneous (VEP)	1.00 LSUM	\$7,877.00 /LSUM	\$7,877.00
Construction Miscellaneous (Relap Guardrail)	1,600.00 LF	\$8.38 /LF	\$13,408.00
OVERRUN ITEMS			\$17,440.00
Lite Smart Workzone System-PCMS	800.00 SD	\$18.80 /SD	\$15,040.00
Lite Smart Workzone System-PTS	200.00 SD	\$12.00 /SD	\$2,400.00
UNDERRUN ITEMS			-\$59,900.00
Piles, Furnished (HP 10 x 42)	-150.00 LF	\$37.00 /LF	-\$5,550.00
Piles, Furnished (HP 10 x 42)	-150.00 LF	\$37.00 /LF	-\$5,550.00
Piles, Driven (HP 10 x 42)	-150.00 LF	\$160.00 /LF	-\$24,000.00
Pile Splice, H-Pile (Non-Biddable)	-1.00 EA	\$400.00 /EA	-\$400.00
Piles, Driven (HP 10 x 42)	-150.00 LF	\$160.00 /LF	-\$24,000.00
Pile Splice, H-Pile (Non-Biddable)	-1.00 EA	\$400.00 /EA	-\$400.00

		CH	ANGE ORDER ACT	IONS		
CHANGE ORDER NO.	(+) Overrun (-) Underrun Amount (S)	%	Appropriated Amount (S)	%	Supplemental Agreement Amount(S)	%
1	\$33,120.00	0.94%	\$33,120.00	0.94%	\$0.00	0.00%
2	\$24,325.56	0.69%	\$24,325.56	0.69%	\$24,325.56	0.69%
TOTAL	\$57,445.56	1.63%	\$57,445.56	1.63%	\$24,325.56	0,69%

Project	CIRB-248D(039)RB	CIRB-248D(039)RB			Jun. 18, 2020	AGENDA ITEM
Number:				Contract ID:	190290	98I
Contractor:	overland corporation		Job Piece No.:	29985(04)	701	
				Highway No.:	COUNTY	ROAD
Designer:	CED #3			Div. / County.:	02 / MARSHALL	
Description:	RESURFACE (ASPHATHE SH-32 JUNCTIO) = 4.979 MILES	ALT) COUNTY ROAD (F N, EXTEND SOUTH, TE	POWELI IEN EAS	L ROAD): FROM ST NEAR LEBA	1 0.2 MILES SOUTH NON. PROJECT LEN	OF GTH
Contract Amount:	\$1,628,785.75	Funds Available:	\$	1,697,390.29	Funds Paid(%):	96%
Change Order	2	Original Time Used:		69%	Revised Time Used:	69%

Change Order No. 2 approves an additional appropriation in the amount of \$58,604.54.

Site Requirement: This change provides payment for the overrun of the asphalt patching pay item required to complete the project as planned due to discovering during construction that the existing pavement was more deteriorated than expected; and for the overrun of the traffic bound surface course pay item required to backfill the shoulders as planned due to the existing shoulders being much lower than anticipated. This change documents the underrun of the asphalt surfacing pay item due to an error calculating the quantity in the plans; and the underrun of the cold milling pay item due to it not being necessary to provide a smooth transition at Bridges B and C as well as the end of the project.

OVERRUN ITEMS			\$143,366.93
Traffic Bound Surface Course Type E	1,330.93 TON	\$26.75 /TON	\$35,602.38
Superpave, Type S3 (Patch) (PG 64-22 OK)	892.46 TON	\$120.75 /TON	\$107,764.55
UNDERRUN ITEMS			-\$84,762.39
Superpave, Type S4 (PG 64-22 OK)	-1,036.46 TON	\$74.70 /TON	-\$77,423.56
Cold Milling Pavement	-3,763.50 SY	\$1.95 /SY	-\$7,338.83

		CH	IANGE ORDER ACT	IONS		
CHANGE ORDER NO.	(+) Overrun (-) Underrun Amount (S)	%	Appropriated Amount (S)	%	Supplemental Agreement Amount(S)	%
1	\$0.00	0.00%	\$0.00	0.00%	\$0.00	0.00%
2	\$58,604.54	3.60%	\$58,604.54	3.60%	\$0.00	0.00%
3	\$10,000.00	0.61%	\$10,000.00	0.61%	\$0.00	0.00%
TOTAL	\$68,604.54	4.21%	\$68,604.54	4.21%	\$0.00	0.00%

Project	STP-246C(030)CI	STP-246C(030)CI			Jul. 10, 2020	AGENDA ITEM
Number:				Contract ID:	170374	98J
Contractor:	ntractor: APAC-CENTRAL, INC.			Job Piece No.:	29374(04)	700
				Highway No.:	COUNTY	ROAD
Designer:	KONERU CONSULTING SERVICES, PLLC.			Div. / County.:	01 / MCINTOSH	
Description:		FACE, AND BRIDGE C OGEE COUNTY LINE,				
Contract Amount:	\$1,108,167.04	Funds Available:	\$	1,138,426.56	Funds Paid(%):	86%
Change Order	3	Original Time Used:		296%	Revised Time Used:	269%

Change Order No. 3 approves a supplemental agreement and an additional appropriation in the amount of \$247.50.

Engineering: This change provides payment for the guardrail delineators pay item required to be installed on the guardrail as specified due to this item being inadvertently omitted from the plans. This change extends the contract time one-hundred and seven days.

\$247.50 NEW ITEM Guardrail Delineators (Type 2, Code 1) 15.00 EA \$16.50 /EA \$247.50

Juai di ali Deline	ators (Type 2, Code T)		13.0	O Ext	Ψ10.50 /	\$= 11 ts
		CE	IANGE ORDER ACT	IONS		
CHANGE ORDER NO.	(+) Overrun (-) Underrun Amount (S)	%	Appropriated Amount (S)	%	Supplemental Agreement Amount(S)	%
1	\$27,372.02	2.47%	\$27,372.02	2.47%	\$27,225.00	2.46%
2	\$2,640.00	0.24%	\$2,640.00	0.24%	\$2,640.00	0.24%
3	\$247.50	0.02%	\$247.50	0.02%	\$247.50	0.02%
TOTAL	\$30,259.52	2.73%	\$30,259.52	2.73%	\$30,112.50	2.72%

Project	HSIPG-243F(033)TR	HSIPG-243F(033)TR		Jul. 02, 2020	AGENDA ITEM		
Number:				190320	98K		
Contractor:	ACTION SAFETY SU	JPPLY CO., LLC	Job Piece No.:	34144(04)	JOIL		
			Highway No.:	I-35			
Designer:	TRAFFIC ENGINEE, INC.	RING CONSULTANTS,	Div. / County.:	07 / MUI	RRAY		
Description:		TRAFFIC SIGNING I-35: FROM THE TEXAS STATE LINE, EXTEND NORTH. PROJECT LENGTH = 57.00 MILES					
Contract Amount:	\$2,605,904.15	Funds Available:	\$2,612,837.99	Funds Paid(%):	11%		
Change Order	1	Original Time Used:	22%	Revised Time Used:	22%		

Change Order No. 1 approves a supplemental agreement and an additional appropriation in the amount of \$6,933.84.

Engineering: This change provides payment for the pipe post pay item required to complete the project as specified due to this item being inadvertently omitted from the plans.

 NEW ITEM
 \$6,933.84

 3" @ 7.58 Galv. Stl. Pipe Post
 519.00 LF
 \$13.36 /LF
 \$6,933.84

	CHANGE ORDER ACTIONS								
CHANGE ORDER NO.	(+) Overrun (-) Underrun Amount (S)	%	Appropriated Amount (S)	%	Supplemental Agreement Amount(S)	%			
1	\$6,933.84	0.27%	\$6,933.84	0.27%	\$6,933.84	0.27%			
TOTAL	\$6,933.84	0.27%	\$6,933.84	0.27%	\$6,933.84	0.27%			

Project	CIRB-251C(095)RB	CIRB-251C(095)RB			Jun. 30, 2020	AGENDA ITEM		
Number:				Contract ID:	190119	98L		
Contractor:	H & H BRIDGE COMPANY		Job Piece No.:	29383(04)	70 L			
			Highway No.:	COUNTY	ROAD			
Designer:	CRAFTON, TULL, & ASSOCIATES, INC.			Div. / County.:	01 / MUSKOGEE			
Description:	CONCHARTY CREEK	BRIDGE AND APPROACHES COUNTY ROAD (EW-082/DUNCAN ROAD): OVER CONCHARTY CREEK, 4.4 MILES WEST OF THE US-64 JUNCTION NEAR HASKELL. PROJECT LENGTH = 0.269 MILE						
Contract Amount:	\$1,234,254.65	Funds Available:	\$	31,273,818.05	Funds Paid(%):	31%		
Change Order	2	Original Time Used:		71%	Revised Time Used:	59%		

Change Order No. 2 approves a supplemental agreement and an additional appropriation in the amount of \$39,563.40.

Engineering: This change provides payment for the additional work required to construct a cross drain in a natural channel near station 12+00.00 due to this work not being included in the plans; and for the geogrid and riprap pay items required to remove and replace unsuitable soils under the expanded footprint of the abutments due to the presence of natural springs. This change extends the contract time seven days to complete this additional work.

NEW ITEMS			\$39,563.40
Geogrid Reinforcement	1,111.00 SY	\$4.40 /SY	\$4,888.40
Type I Plain Riprap (Surge Rock)	370.00 TON	\$40.00 /TON	\$14,800.00
42" Corrugated Polypropylene Pipe	75.00 LF	\$130.00 /LF	\$9,750.00
Trench Excavation	67.00 CY	\$30.00 /CY	\$2,010.00
Standard Bedding Material, Class C	47.00 CY	\$45.00 /CY	\$2,115.00
Type D4 Culvert End Treatment	2.00 EA	\$3,000.00 /EA	\$6,000.00

CHANGE ORDER ACTIONS								
CHANGE ORDER NO.	(+) Overrun (-) Underrun Amount (S)	%	Appropriated Amount (S)	%	Supplemental Agreement Amount(S)	%		
1	\$0.00	0.00%	\$0.00	0.00%	\$0.00	0.00%		
2	\$39,563.40	3.21%	\$39,563.40	3.21%	\$39,563.40	3.21%		
TOTAL	\$39,563,40	3.21%	\$39,563.40	3.21%	\$39,563.40	3.21%		

Project	CIRB-252D(019)RB		CO APPROVAL:	Jun. 19, 2020	AGENDA ITEM			
Number:	55 08 08 00 - 1 See 1 Care 1 William 1 Parties		Contract ID:	180227	98M			
Contractor:	B & B BRIDGE COMP	& B BRIDGE COMPANY, LLC		29867(04)	70111			
			Highway No.:	COUNTY ROA	AD (NS-330)			
Designer:	CED #8		Div. / County.:	04 / NC	BLE			
Description:		BRIDGE AND APPROACHES COUNTY ROAD (NS-330): OVER MULE CREEK, 1.3 MILES NORTH OF THE US-64 JUNCTION NEAR SUMNER. PROJECT LENGTH = 0.170 MILE						
Contract Amount:	\$429,155.24	Funds Available:	\$440,333.44	Funds Paid(%):	97%			
Change Order	2	Original Time Used:	80%	Revised Time Used:	80%			

Change Order No. 2 approves a supplemental agreement and an additional appropriation in the amount of \$1,650.00.

Site Requirement: This change provides payment for the additional mobilization required to complete additional riprap installation beyond those depicted in the plans due to a request by the Oklahoma Department of Environmental Quality.

NEW ITEM						\$1,650.00
Construction Mis	onstruction Miscellaneous (Remobilization)			0 LSUM	\$1,650.00 /LSUM	\$1,650.00
		CH	LANGE ORDER ACT	TONS		
CHANGE ORDER NO.	(+) Overrun (-) Underrun Amount (S)	%	Appropriated Amount (S)	%	Supplemental Agreement Amount(S)	%
1	\$9,528.20	2.22%	\$9,528.20	2.22%	\$0.00	0.00%
2	\$1,650.00	0.38%	\$1,650.00	0.38%	\$1,650.00	0.38%
TOTAL	\$11,178,20	2.60%	\$11,178.20	2.60%	\$1,650.00	0.38%

Project	STP-255D(499)CO		CO APPROVAL:	Jun. 22, 2020	AGENDA ITEM			
Number:			Contract ID:	190250	98N			
Contractor:	WYATT CONTRACTING, INC.		Job Piece No.:	32591(04)	7011			
			Highway No.:	COUNTY ROA	D (BRITTON			
Designer:	POE & ASSOCIATES	, INC.	Div. / County.:	04 / OKLAHOMA				
Description:		BRIDGE AND APPROACHES COUNTY ROAD (BRITTON ROAD): OVER TRIBUTARY OF NORTH CANADIAN RIVER, 11.3 MILES EAST OF I-35 IN JONES. PROJECT LENGTH = 0.133 MILE						
Contract Amount:	\$508,497.03	Funds Available:	\$522,586.65	Funds Paid(%):	84%			
Change Order	3	Original Time Used:	48%	Revised Time Used:	48%			

Change Order No. 3 approves a supplemental agreement and an additional appropriation in the amount of \$9,788.22.

Site Requirement: This change provides payment for the aggregate base and filter blanket pay items required to stabilize an area of subgrade due to a high groundwater elevation.

NEW ITEMS			\$9,788.22
Aggregate Base Type A	28.00 CY	\$88.74 /CY	\$2,484.72
Type II-A Filter Blanket	150.00 TON	\$48.69 /TON	\$7,303.50

CHANGE ORDER ACTIONS								
CHANGE ORDER NO.	(+) Overrun (-) Underrun Amount (S)	%	Appropriated Amount (S)	%	Supplemental Agreement Amount(S)	%		
2	\$4,301.40	0.85%	\$4,301.40	0.85%	\$4,301.40	0.85%		
3	\$9,788.22	1.92%	\$9,788.22	1.92%	\$9,788.22	1.92%		
ГОТАL	\$14,089.62	2.77%	\$14,089.62	2.77%	\$14,089.62	2.77%		

Project	NHPP-256N(034)PM / H	NHPP-256N(034)PM / HSIPG-256N(041)PM			Jul. 09, 2020	AGENDA ITEM		
Number:				Contract ID:	190020	980		
Contractor:	SHERWOOD CONSTR	*		Job Piece No.:	28967(04)	700		
				Highway No.:	US-7	75		
Designer:	CABBINESS ENGINEERING, LLC			Div. / County.:	01 / OKMULGEE			
Description:	FROM 1.4 MILES NO	INTERSECTION MODIFICATION AND CABLE BARRIER US-75: AT MULTIPLE LOCATIONS FROM 1.4 MILES NORTH OF THE SH-56 JUNCTION, BETWEEN OKMULGEE AND BEGGS. PROJECT LENGTH = 4.861 MILES						
Contract Amount:	\$4,085,462.55	Funds Available:	\$	4,111,302.61	Funds Paid(%):	97%		
Change Order	6	Original Time Used:		113%	Revised Time Used:	101%		

Change Order No. 6 approves a supplemental agreement resulting in an underrun to the contract in the amount of \$8.00.

Site Requirement: This change provides for the construction of additional pipe lengths and end sections to meet proper slope requirements; and for the additional mobilization of the signing subcontractor while waiting for the roadway slopes to be corrected. This change documents the underrun of the temporary silt dike pay item due to less quantity being needed than estimated. This change extends the contract time five days to complete this additional work.

NEW ITEMS			\$7,262.00
Mobilization (Remobilization)	1.00 LSUM	\$962.00 /LSUM	\$962.00
18" Prefab. Culvert End Sec., Round	1.00 EA	\$1,400.00 /EA	\$1,400.00
24" x 38" Prefab. Culvert End Sec., Elliptical	2.00 EA	\$2,450.00 /EA	\$4,900.00
UNDERRUN ITEM			-\$7,270.00
Temporary Silt Dike	-727.00 LF	\$10.00 /LF	-\$7,270.00

	CHANGE ORDER ACTIONS									
CHANGE ORDER NO.	(+) Overrun (-) Underrun Amount (S)	%	Appropriated Amount (S)	%	Supplemental Agreement Amount(S)	%				
1	\$0.00	0.00%	\$0.00	0.00%	\$0.00	0.00%				
2	\$5,310.28	0.13%	\$5,310.28	0.13%	\$5,310.28	0.13%				
3	\$0.00	0.00%	\$0.00	0.00%	\$0.00	0.00%				
4	\$4,714.78	0.12%	\$4,714.78	0.12%	\$2,414.78	0.06%				
5	\$15,815.00	0.39%	\$15,815.00	0.39%	\$9,200.00	0.23%				
6	-\$8.00	0.00%	\$0.00	0.00%	\$0.00	0.00%				
TOTAL	\$25,832,06	0.63%	\$25,840.06	0.63%	\$16,925.06	0.41%				

Project	TAP-256D(043)TP	AP-256D(043)TP			Jul. 09, 2020	AGENDA ITEM	
Number:		₽			180140	98P	
Contractor :	CROSSLAND HEAVY	CROSSLAND HEAVY CONTRACTORS INC.			32991(04)	301	
	Highway No.: CITY ST				CITY STREET	(OKMULGE	
Designer:	R.L. SHEARS COMPA	R.L. SHEARS COMPANY			01 / OKMULGEE		
Description:		VEMENTS (SIDEWALK EXTEND NORTH IN TH					
Contract Amount:	\$772,000.00				94,188.00 Funds Paid(%):		
Change Order	1	Original Time Used:		70%	Revised Time Used:	70%	

Change Order No. 1 approves a supplemental agreement and an additional appropriation in the amount of \$22,188.00.

Engineering: This change provides payment for the construction signs pay item required to complete the project as specified due to this item being inadvertently omitted from the plans. This change provides for the utilization of thermoplastic traffic stripe required to complete the project as planned in lieu of the multi-polymer traffic stripe due to availability issues.

NEW ITEMS						\$23,388.00
Traffic Stripe (Plastic)(Symbols, Words, etc.)		4.0	4.00 EA		\$6,000.00	
Construction Si	gns 16.00 SF to 32.99 SF		5,796.00 SD		\$3.00 /SD	\$17,388.00
UNDERRUN I	TEM					-\$1,200.00
	Traffic Stripe (Multi-Poly.)(Symbols)		-4.00 EA		\$300.00 /EA	-\$1,200.00
		CI	HANGE ORDER ACT	IONS		
CHANGE ORDER NO.	(+) Overrun (-) Underrun Amount (S)	%	Appropriated Amount (S)	%	Supplemental Agreement Amount(S)	%
1	\$22,188.00	2.87%	\$22,188.00	2.87%	\$22,188.00	2.87%

\$22,188.00

\$22,188.00

TOTAL

2.87%

2.87%

\$22,188.00

2.87%

Project	CIRB-258D(051)RB		CO APPROVAL:	Jun. 18, 2020	AGENDA ITEM
Number:			Contract ID:	190056	98Q
Contractor :	RRY SERVICES LLC		Job Piece No.:	30709(04)	700
			Highway No.:	COUNTY ROA	AD (EW-128)
Designer:	GUY ENGINEERING	SERVICES, INC.	Div. / County.:	08 / OTT	AWA
Description:		OACHES COUNTY ROA OURI STATE LINE. PRO			LES
Contract Amount:	\$625,224.80	Funds Available:	\$653,763.80	Funds Paid(%):	96%
Change Order	1	Original Time Used:	100%	Revised Time Used:	100%

Change Order No. 1 approves an additional appropriation in the amount of \$21,459.00.

Site Requirement: This change provides payment for the overrun of multiple erosion control pay items required to provide adequate temporary and permanent erosion control on all disturbed areas of the project due to more areas being disturbed than expected; for the overrun of the unclassified excavation and traffic bound surface course pay items required to complete additional embankment requirements due to the grade being raised in a section of the project; for the overrun of the guardrail end treatment pay item required to protect the northeast corner of the bridge in lieu of curving the guardrail as planned; and for the overrun of the galvanized steel gate pay item required to install a larger gate to facilitate larger vehicles used by an adjacent landowner.

OVERRUN ITEMS			\$21,459.00
Unclassified Excavation	104.00 CY	\$25.00 /CY	\$2,600.00
Temporary Silt Fence	169.00 LF	\$6.00 /LF	\$1,014.00
Solid Slab Sodding	525.00 SY	\$15.00 /SY	\$7,875.00
Traffic Bound Surface Course Type E	67.00 TON	\$45.00 /TON	\$3,015.00
Gate, Galvanized Steel	1.00 EA	\$1,000.00 /EA	\$1,000.00
Type I-A Plain Riprap	16.00 TON	\$45.00 /TON	\$720.00
Type I-A Filter Blanket	21.00 TON	\$35.00 /TON	\$735.00
Guardrail End Treatment (31")	1.00 EA	\$4,500.00 /EA	\$4,500.00

		CH	IANGE ORDER ACT	IONS		
CHANGE ORDER NO.	(+) Overrun (-) Underrun Amount (S)	%	Appropriated Amount (S)	%	Supplemental Agreement Amount(S)	%
i	\$21,459.00	3.43%	\$21,459.00	3.43%	\$0.00	0.00%
2	\$7,080.00	1.13%	\$7,080.00	1.13%	\$7,080.00	1.13%
TOTAL	\$28,539.00	4.56%	\$28,539.00	4.56%	\$7,080.00	1.13%

Project	CIRB-258D(051)RB		CO APPROVAL:	Jul. 06, 2020	AGENDA ITEM
Number:			Contract ID:	190056	98R
Contractor:	RRY SERVICES LLC		Job Piece No.:	30709(04)	Jore
			Highway No.:	COUNTY ROA	AD (EW-128)
Designer:	GUY ENGINEERING S	SERVICES, INC.	Div. / County.:	08 / OTTAWA	
Description:		ACHES COUNTY ROA OURI STATE LINE. PRO			LES
Contract Amount:	\$625,224.80	Funds Available:	\$653,763.80	Funds Paid(%):	96%
Change Order	2	Original Time Used:	100%	Revised Time Used:	100%

Change Order No. 2 approves a supplemental agreement and an additional appropriation in the amount of \$7,080.00.

Site Requirement: This change provides payment for the additional work required to construct a permanent sediment basin from station 11+40 to 12+00 Rt. due to erosion occurring from concentrated flows in lieu of sheet flows as expected.

NEW ITEM	llawaaya (Cadimant Dagin	\ \ \ \ \ \ \ \ \ \ \ \ \ \ \ \ \ \ \	1.0	0 LSUM	\$7,080.00 /LSUM	\$7,080.00 \$7,080.0
Construction ivis	onstruction Miscellaneous (Sediment Basin)				\$7,000.00 /EBCH	ψ1,000.0
		CE	IANGE ORDER ACT	IONS		
CHANGE ORDER NO.	(+) Overrun (-) Underrun Amount (S)	%	Appropriated Amount (S)	%	Supplemental Agreement Amount(S)	%
1	\$21,459.00	3.43%	\$21,459.00	3.43%	\$0.00	0.00%
2	\$7,080.00	1.13%	\$7,080.00	1.13%	\$7,080.00	1.13%
TOTAL	\$28,539.00	4.56%	\$28,539.00	4.56%	\$7,080.00	1.13%

Project	E-SAP-3500(088)ES		CO APPROVAL:	Jul. 07, 2020	AGENDA ITEM	
Number:			Contract ID:	190392	98S	
Contractor:	MANHATTAN ROAD	& BRIDGE COMPANY	Job Piece No.:	34596(04)	705	
			Highway No.:	I-3	5	
Designer:	OKLA. DEPT. OF TRA	NSPORTATION	Div. / County.:	04 / PAYNE		
Description:		REPAIR VEHICLE IMI AR STILLWATER. PRO				
Contract Amount:	\$643,850.00	Funds Available:	\$699,734.01	Funds Paid(%):	96%	
Change Order	2	Original Time Used:	36%	Revised Time Used:	36%	

Change Order No. 2 approves a supplemental agreement and an additional appropriation in the amount of \$11,131.74.

Site Requirement: This change provides payment for the CLSM backfill pay item required to fill the area under the approach slab due to the existing foam jacked material not being reusable; and for the concrete pavement pay item required to provide a smooth transition between the roadway and the approach slab due to some of the existing slabs being broken.

NEW ITEMS			\$11,131.74
P. C. Concrete for Pavement	6.00 CY \$429.93 /CY		\$2,579.58
CLSM Backfill	72.00 CY	\$118.78 /CY	\$8,552.16

CHANGE ORDER NO.	(+) Overrun (-) Underrun Amount (S)	CF %	Appropriated Amount (S)	TONS %	Supplemental Agreement Amount(S)	%
1	\$28,344.27	4.40%	\$28,344.27	4.40%	\$28,344.27	4.40%
2	\$11,131.74	1.73%	\$11,131.74	1.73%	\$11,131.74	1.73%
COTAL	\$39,476.01	6.13%	\$39,476.01	6.13%	\$39,476.01	6.13%

Project	SSP-013N(176)PM		CO APPROVAL:	Jul. 01, 2020	AGENDA ITEM
Number:			Contract ID:	190370	98T
Contractor:	DUIT CONSTRUCTION	ON COMPANY, INC.	Job Piece No.:	34329(04)	701
			Highway No.:	US-6	59
Designer:	LOCHNER		Div. / County.:	02 / PITTSBURG	
Description:		BILITATION US-69: FROM			ES
Contract Amount:	\$6,365,930.45	Funds Available:	\$6,365,930.45	Funds Paid(%):	27%
Change Order	1	Original Time Used:	31%	Revised Time Used:	31%

Change Order No. 1 approves a supplemental agreement resulting in an underrun to the contract in the amount of \$12,648.68.

Scope: This change provides for the utilization of asphalt millings to complete the shouldering operations throughout this project in lieu of the traffic bound surface course material specified in the contract due to a request made by the contractor and approved by the Department which will result in a cost savings to the contract.

NEW ITEM			\$133,991.28
Traffic Bound Surface Course Type E (Asphalt Millings)	6,052.00 TON	\$22.14 /TON	\$133,991.28
UNDERRUN ITEM			-\$146,639.96
Traffic Bound Surface Course Type E	-6,052.00 TON	\$24.23 /TON	-\$146,639.96

		CH	IANGE ORDER ACT	IONS		
CHANGE ORDER NO.	(+) Overrun (-) Underrun Amount (S)	%	Appropriated Amount (S)	%	Supplemental Agreement Amount(S)	%
1	-\$12,648.68	-0.20%	\$0.00	0.00%	\$0.00	0.00%
TOTAL	-\$12,648.68	-0,20%	\$0.00	0.00%	\$0.00	0.00%

Project	STP-264B(062)PM / ST	TP-264B(062)PM / STP-264C(063)PM			Jul. 07, 2020	AGENDA ITEM
Number:				Contract ID:	190264	98U
Contractor :	HUB CONSTRUCTION, INC.			Job Piece No.:	28835(04)	700
				Highway No.:	US-2	71
Designer:	OKLA, DEPT, OF TRA	OKLA. DEPT. OF TRANSPORTATION			02 / PUSHM	IATAHA
Description:		DACHES US-271: OVER OF THE SH-3 JUNCTIO E				1
Contract Amount:	\$2,175,792.02	Funds Available:	\$	2,178,759.42	Funds Paid(%):	10%
Change Order	1	Original Time Used:		9%	Revised Time Used:	9%

Change Order No. 1 approves a supplemental agreement and an additional appropriation in the amount of \$2,967.40.

Site Requirement: This change provides payment for the rock excavation pay item required to complete the Finley project as specified due to discovering during construction that rock was present in the bridge excavation.

 NEW ITEM
 \$2,967.40

 Rock Excavation (Bridge A) - 28835(04)
 148.37 CY
 \$20.00 /CY
 \$2,967.40

		CF	IANGE ORDER ACT	IONS		
CHANGE ORDER NO.	(+) Overrun (-) Underrun Amount (S)	%	Appropriated Amount (S)	%	Supplemental Agreement Amount(S)	%
1	\$2,967.40	0.14%	\$2,967.40	0.14%	\$2,967.40	0.14%
TOTAL	\$2,967.40	0.14%	\$2,967.40	0.14%	\$2,967.40	0.14%

Project	STP-266B(072)IG		CO APPROVAL:	Jul. 15, 2020	AGENDA ITEM
Number:			Contract ID:	190328	98V
Contractor:	ELLSWORTH CONSTR	RUCTION, LLC	Job Piece No.:	33314(04)	<i>7</i> 0 (
				CITY STREE	T (PINE ST
Designer:	KELLOGG ENGINEER	ING, INC.	Div. / County.:	08 / RO	GERS
Description:		LT) CITY STREET (PIN ATOOSA. PROJECT LEI	IE STREET): FROM THI NGTH = 2.982 MILES	E SH-167 JUNCTION	,
Contract Amount:	\$809,001.10	Funds Available:	\$855,274.70	Funds Paid(%):	95%
Change Order	2	Original Time Used:	153%	Revised Time Used:	128%

Change Order No. 2 approves a supplemental agreement and an additional appropriation in the amount of \$46,273.60.

Site Requirement: This change provides payment for the overrun of the asphalt patching pay item required to complete repairs to the roadway due to discovering during construction that it was more deteriorated than planned; and for the concrete driveway and removal of concrete driveway pay items required to remove and replace two driveway terminals to provide a better transition to the new mainline elevation. This change documents the underrun of the aggregate base pay item due to it being unnecessary to patch the base layer. This change extends the contract time three days to remove and replace the concrete driveways.

NEW ITEMS			\$7,981.60
Removal of Concrete Driveway	80.00 SY	\$23.54 /SY	\$1,883.20
6" Concrete Driveway (H.E.S.)	80.00 SY	\$76.23 /SY	\$6,098.40
OVERRUN ITEM			\$47,352.00
Superpave, Type S3 (Patch) (PG 64-22 OK)	631.36 TON	\$75.00 /TON	\$47,352.00
UNDERRUN ITEM			-\$9,060.00
Aggregate Base Type A	-302.00 CY	\$30.00 /CY	-\$9,060.00

CHANGE ORDER NO.	(+) Overrun (-) Underrun Amount (S)	%	Appropriated Amount (S)	%	Supplemental Agreement Amount(S)	%
1	\$0.00	0.00%	\$0.00	0.00%	\$0.00	0.00%
2	\$46,273.60	5.72%	\$46,273.60	5.72%	\$7,981.60	0.99%
ГОТАL	\$46,273.60	5.72%	\$46,273.60	5.72%	\$7,981.60	0.99%

Project	HSIPG-269N(050)AD		C	O APPROVAL:	Jul. 02, 2020	AGENDA ITEM
Number:			Co	ontract ID:	190298	98W
Contractor:	TOM HUDSON PAVIN	TOM HUDSON PAVING, INC.			32939(04)	3011
				ghway No.:	US-81 (BROAL	OWAY STRE
Designer:	SMITH, ROBERTS, &	SMITH, ROBERTS, & BALDSCHWILER, LLC.			07 / STE	PHENS
Description:		VEMENTS (SIDEWAL) JE, EXTEND NORTH IN				LE
Contract Amount:	\$320,729.46	Funds Available:		47,275.63	Funds Paid(%):	100%
Change Order	ì	Original Time Used:		87%	Revised Time Used:	87%

Change Order No. 1 approves an additional appropriation in the amount of \$26,546.17.

Site Requirement: This change provides payment for the overrun of the concrete driveway pay item required to reconstruct three driveways due to discovering during construction that they were too steep to be ADA compliant.

 OVERRUN ITEM
 \$26,546.17

 8" Concrete Driveway
 218.11 SY
 \$121.71 /SY
 \$26,546.17

		CH	IANGE ORDER ACT	IONS		
CHANGE ORDER NO.	(+) Overrun (-) Underrun Amount (S)	%	Appropriated Amount (S)	%	Supplemental Agreement Amount(S)	0/0
1	\$26,546.17	8.28%	\$26,546.17	8.28%	\$0.00	0.00%
TOTAL	\$26,546.17	8.28%	\$26,546.17	8.28%	\$0.00	0.00%

Project	SBR-272N(292)SB	BR-272N(292)SB			Jul. 06, 2020	AGENDA ITEM
Number:					200036	98X
Contractor: PBX CORPORATION		I		Job Piece No.:	30604(04)	J071
			Highway No.:	US-64/CITY	STREET	
Designer:	MACARTHUR ASSO	MACARTHUR ASSOCIATES			08 / TU	LSA
Description:		TATION US-64/CITY ST 151. 209TH W AVE, OVE				
Contract Amount:	\$1,856,453.77	Funds Available:	\$	1,856,453.77	Funds Paid(%):	59%
Change Order	1	1 Original Time Used:		47%	Revised Time Used:	47%

Change Order No. 1 approves a supplemental agreement resulting in an underrun to the contract in the amount of \$1.44.

Site Requirement: This change provides for the utilization of aggregate base in lieu of stabilized subgrade as planned to provide a better and more efficient product due to this work being located inside confined areas.

NEW ITEM			\$16,848.56
Aggregate Base Type A	376.00 CY	\$44.81 /CY	\$16,848.56
UNDERRUN ITEM			-\$16,850.00
Stabilized Subgrade	-1,685.00 SY	\$10.00 /SY	-\$16,850.00
	CHANGE ORDER ACTIONS		

		CH	IANGE ORDER ACT	IONS		
CHANGE ORDER NO.	(+) Overrun (-) Underrun Amount (S)	%	Appropriated Amount (S)	%	Supplemental Agreement Amount(S)	%
1	-\$1.44	0.00%	\$0.00	0.00%	\$0.00	0.00%
TOTAL	-\$1.44	0.00%	\$0.00	0.00%	\$0.00	0.00%

Project	STP-272B(266)PM			CO APPROVAL:	Jul. 08, 2020	AGENDA ITEM	
Number:				Contract ID:	190335	98Y	
Contractor:	TRI-STAR CONSTRUC	TRI-STAR CONSTRUCTION, LLC		Job Piece No.:	31885(04)	<i>y</i> 0.1	
				Highway No.:	SH-11		
Designer:	OKLA. DEPT. OF TRANSPORTATION			Div. / County.:	08 / TULSA		
Description:		ROACHES SH-11: OVER DIRTY BUTTER CREEK, 1.2 MILES WEST OF ON IN TULSA. PROJECT LENGTH = 0.075 MILE					
Contract Amount:	\$1,753,055.53	Funds Available:	\$1	,755,305.53	Funds Paid(%):	44%	
Change Order	2	Original Time Used:		32%	Revised Time Used:	32%	

Change Order No. 2 approves a supplemental agreement and an additional appropriation in the amount of \$2,250.00.

Site Requirement: This change provides payment for the additional work required to change the detour direction signage from North and South to East and West to match the permanent signage for SH-11.

NEW ITEM						\$2,250.00
Construction Mis	scellaneous (Detour Sign Ad	justments)	1.0	0 LSUM	\$2,250.00 /LSUM	\$2,250.00
1		CH	IANGE ORDER ACT	IONS		
CHANGE ORDER NO.	(+) Overrun (-) Underrun Amount (S)	%	Appropriated Amount (S)	%	Supplemental Agreement Amount(S)	%
1	\$0.00	0.00%	\$0.00	0.00%	\$0.00	0.00%
2	\$2,250.00	0.13%	\$2,250.00	0.13%	\$2,250.00	0.13%
TOTAL	\$2,250.00	0.13%	\$2,250.00	0.13%	\$2,250.00	0.13%

Project	HSIPG-272F(180)TR			CO APPROVAL:	Jun. 18, 2020	AGENDA ITEM
Number:			(Contract ID:	180071	98Z
Contractor:	ACTION SAFETY SUP	PLY CO., LLC	J	ob Piece No.:	32626(04)	202
			I	lighway No.:	INTERSTATES	JUS HWYS/
Designer:	TRAFFIC ENGINEERING CONSULTANTS,			Div. / County.:	08 / TULSA	
	INC.					
Description:		TERSTATES/US HWYS				IPLE
	LOCATIONS IN THE	CITY OF TULSA. PROJ	ECT LEN	GIH = 0.00 MI	LE	
Contract Amount:	\$383,768.51	Funds Available:	\$3	387,128.33	Funds Paid(%):	57%
Change Order	1	Original Time Used:		78%	Revised Time Used:	78%

Change Order No. 1 approves a supplemental agreement and an additional appropriation in the amount of \$3,359.82.

Site Requirement: This change provides payment for the utilization of guardrail in lieu of sand-filled attenuators as planned to protect a monotube structure due to the slopes not being conducive for the sand attenuators.

NEW ITEMS			\$9,287.82
Beam Guardrail W-Beam Single	275.00 LF	\$25.58 /LF	\$7,034.50
Guardrail Bridge Conn-Trail End (31")	1.00 EA	\$1,148.32 /EA	\$1,148.32
Guardrail Trail End Turndown (31")	1.00 EA	\$1,105.00 /EA	\$1,105.00
UNDERRUN ITEM			-\$5,928.00
Sand Filled Impact Attenuation Module	-19.00 EA	\$312.00 /EA	-\$5,928.00

CHANGE ORDER NO.	(+) Overrun (-) Underrun Amount (S)	%	Appropriated Amount (S)	%	Supplemental Agreement Amount(S)	%
1	\$3,359.82	0.88%	\$3,359.82	0.88%	\$3,359.82	0.88%
TOTAL	\$3,359.82	0.88%	\$3,359.82	0.88%	\$3,359.82	0.88%

Project	NHPP-273N(053)3P /	SSR-273N(054)SR	C	CO APPROVAL:	Jun. 30, 2020	AGENDA ITEM	
Number:			C	ontract ID:	200130	98AA	
Contractor:	ROSSCON, LLC		Jo	ob Piece No.:	32791(04)	<i>501111</i>	
			н	ighway No.:	SH-51		
Designer:	OKLA. DEPT. OF TR	OKLA. DEPT. OF TRANSPORTATION			01 / WAGONER		
Description:		PHALT) SH-51: FROM 4.2 MILES SOUTHEAST OF THE CREEK TURNPIKE, EAST NEAR COWETA. PROJECT LENGTH = 4.490 MILES					
Contract Amount:	\$2,170,629.85	Funds Available: \$		208,509.05	Funds Paid(%):	96%	
Change Order	1	Original Time Used:		26%	Revised Time Used:	26%	

Change Order No. 1 approves a supplemental agreement and an additional appropriation in the amount of \$37,879.20.

Site Requirement: This change provides payment for the overrun of the asphalt surfacing pay item due to extending the project to allow for a better tie-in with the existing roadway; and for the utilization of continuous rumble strip on the center turn lane in lieu of cyclical as specified in the plans due to the incorrect pay item being included in the plans.

		\$7,365.60
24,552.00 LF	\$0.30 /LF	\$7,365.60
		\$35,424.00
432.00 TON	\$82.00 /TON	\$35,424.00
		-\$4,910.40
-24,552.00 LF	\$0.20 /LF	-\$4,910.40
	432.00 TON	432.00 TON \$82.00 /TON

CHANGE ORDER NO.	(+) Overrun (-) Underrun Amount (S)	%	Appropriated Amount (S)	%	Supplemental Agreement Amount(S)	%
1	\$37,879.20	1.75%	\$37,879.20	1.75%	\$7,365.60	0.34%
TOTAL	\$37,879.20	1.75%	\$37,879.20	1.75%	\$7,365.60	0.34%

Change Orders with Cumulative Total Greater than \$75,000

AUGUST 03, 2020 Commission Meeting

STP-21D(078)CI	ITEM	COUNTY	PROJECT NUMBER	FED OVER	CONTRACT	JPN	CHANGE ORDER	UNDER/ OVER RUN
99C COMANCHE SBR-4400(056)SB □ 190344 3388604 003 \$100,00 99D CREEK STP-219B(054)SS □ 170254 2792504 005 \$15,43 99E CUSTER STP-120C(133)PM □ 200009 2414510 001 \$342,22 99F ELLIS NHPP-223N(011) □ 180045 2422304 003 \$221,80 99G MAJOR SBR-247C(025)SB □ 190384 2947704 002 \$76,43 99H MCCLAIN NHPP1-3500-(074)PM □ 190013 2722004 003 \$1,071,97 991 MCCLAIN NHPP1-3500-(074)PM □ 190013 2722004 004 \$890 99J MCCLAIN STP-244D(066)C1 □ 190179 3011104 003 \$120,65 99K MCINTOSH CIRB-246C(039)RB □ 180201 2850204 002 \$97,47 99L MCINTOSH NHPP-246N(027) □ 180055 2975504 014 \$25,60 99M OKFUSKEE STP-254C(035) □ 170132 2891904 010 \$17,66 99N OKLAHOMA NHPP1-3500-(066)FP □ 180139 2789704 020 \$327,34 99O OKLAHOMA NHPP1-3500-(066)FP □ 180293 3110204 010 \$95,78 99O OKLAHOMA STP-255C(430)AG / STP-255C(431)AG □ 180205 3119304 006 \$76,24 99Q SEMINOLE STP-167B(122)PM □ 180304 2100607 004 \$21,24 99R SEMINOLE STP-167B(122)PM □ 180303 2891104 004 \$48,24 99S SEMINOLE STP-267C(045)SS □ 180033 2891104 004 \$48,24 99S SEMINOLE STP-267C(045)SS □ 180030 23244104 003 \$12,000	99A	BECKHAM	• •		190100	3099804	005	\$106,720.00
99D CREEK STP-219B(054)SS □ 170254 2792504 005 \$15,43 99E CUSTER STP-120C(133)PM □ 200009 2414510 001 \$342,22 99F ELLIS NHPP-223N(011) □ 180045 2422304 003 \$221,86 99G MAJOR SBR-247C(025)SB □ 190384 2947704 002 \$76,43 99H MCCLAIN NHPPI-3500-(074)PM □ 190013 2722004 003 \$1,071,97 99I MCCLAIN NHPPI-3500-(074)PM □ 190013 2722004 004 \$890 99J MCCLAIN STP-244D(066)C1 □ 190179 3011104 003 \$120,66 99K MCINTOSH CIRB-246C(039)RB □ 180201 2850204 002 \$97,47 99L MCINTOSH NHPP-246N(027) □ 180055 2975504 014 \$825,60 99M OKFUSKEE STP-254C(035) □ 170132 2891904 010 \$17,66 99N OKLAHOMA NHPPI-3500-(066)FP □ 180139 2789704 020 \$327,34 99O OKLAHOMA STP-255C(430)AG / □ 180203 3110204 010 \$95,78 STP-255C(431)AG 99P OKMULGEE STP-256C(044)C1 □ 180205 3119304 006 \$76,24 99Q SEMINOLE STP-167B(122)PM □ 180304 2100607 004 \$21,24 99R SEMINOLE STP-167B(122)PM □ 180303 2891104 004 \$48,24 99S SEMINOLE STP-267C(045)SS □ 180303 2891104 004 \$48,24 1100000 23541044 003	99B	CHOCTAW	STP-112D(078)CI	П	180260	2482104	002	\$283,766.00
99E CUSTER STP-120C(133)PM □ 200009 2414510 001 \$342,22 99F ELLIS NHPP-223N(011) □ 180045 2422304 003 \$221,80 99G MAJOR SBR-247C(025)SB □ 190384 2947704 002 \$76,42 99H MCCLAIN NHPPI-3500-(074)PM □ 190013 2722004 003 \$1,071,97 99I MCCLAIN NHPPI-3500-(074)PM □ 190013 2722004 004 -\$90 99J MCCLAIN STP-244D(066)CI □ 190179 3011104 003 \$120,66 99K MCINTOSH CIRB-246C(039)RB □ 180201 2850204 002 \$97,47 99L MCINTOSH NHPP-246N(027) □ 180055 2975504 014 -\$25,60 99M OKFUSKEE STP-254C(035) □ 170132 2891904 010 \$17,66 99N OKLAHOMA NHPPI-3500-(066)FP □ 180139	99C	COMANCHE	SBR-4400(056)SB		190344	3388604	003	\$100,000.00
99F ELLIS NHPP-223N(011)	99D	CREEK	STP-219B(054)SS		170254	2792504	005	\$15,431.50
99G MAJOR SBR-247C(025)SB ☐ 190384 2947704 002 \$76,43 99H MCCLAIN NHPPI-3500-(074)PM ☐ 190013 2722004 003 \$1,071,97 99I MCCLAIN NHPPI-3500-(074)PM ☐ 190013 2722004 004 -\$96 99J MCCLAIN STP-244D(066)CI ☐ 190179 3011104 003 \$120,66 99K MCINTOSH CIRB-246C(039)RB ☐ 180201 2850204 002 \$97,47 99L MCINTOSH NHPP-246N(027) ☐ 180055 2975504 014 -\$25,66 99M OKFUSKEE STP-254C(035) ☐ 170132 2891904 010 \$17,66 99N OKLAHOMA NHPPI-3500-(066)FP ☐ 180139 2789704 020 \$327,36 99O OKLAHOMA STP-255C(430)AG / STP-255C(431)AG 99P OKMULGEE STP-256C(044)CI ☐ 180205 3119304 006 \$76,26 99Q SEMINOLE STP-167B(122)PM ☐ 180304 2100607 004 \$21,26 99R SEMINOLE STP-167B(122)PM ☐ 180303 2891104 004 \$48,26 99S SEMINOLE STP-267C(045)SS ☐ 180033 2891104 004 \$48,26	99E	CUSTER	STP-120C(133)PM		200009	2414510	001	\$342,224.74
99H MCCLAIN NHPPI-3500-(074)PM ☐ 190013 2722004 003 \$1,071,97 99I MCCLAIN NHPPI-3500-(074)PM ☐ 190013 2722004 004 -\$90 99J MCCLAIN STP-244D(066)CI ☐ 190179 3011104 003 \$120,69 99K MCINTOSH CIRB-246C(039)RB ☐ 180201 2850204 002 \$97,47 99L MCINTOSH NHPP-246N(027) ☐ 180055 2975504 014 -\$25,60 99M OKFUSKEE STP-254C(035) ☐ 170132 2891904 010 \$17,66 99N OKLAHOMA NHPPI-3500-(066)FP ☐ 180139 2789704 020 \$327,36 99O OKLAHOMA STP-255C(430)AG / ☐ 180293 3110204 010 \$95,76 99P OKMULGBE STP-256C(044)CI ☐ 180205 3119304 006 \$76,26 99Q SEMINOLE STP-167B(122)PM ☐ 180304 2100607 004 \$21,26 99S SEMINOLE STP-167B(122)PM ☐ 180304 2100607 005 \$84,76 99S SEMINOLE STP-167B(122)PM ☐ 180303 2891104 004 \$48,26 99S SEMINOLE STP-267C(045)SS ☐ 180033 2891104 004 \$48,26 99S SEMINOLE STP-267C(045)SS	99F	ELLIS	NHPP-223N(011)		180045	2422304	003	\$221,860.00
99I MCCLAIN NHPPI-3500-(074)PM	99G	MAJOR	SBR-247C(025)SB		190384	2947704	002	\$76,433.40
99J MCCLAIN STP-244D(066)CI □ 190179 3011104 003 \$120,69 99K MCINTOSH CIRB-246C(039)RB □ 180201 2850204 002 \$97,47 99L MCINTOSH NHPP-246N(027) □ 180055 2975504 014 -\$25,60 99M OKFUSKEE STP-254C(035) □ 170132 2891904 010 \$17,64 99N OKLAHOMA NHPPI-3500-(066)FP □ 180139 2789704 020 \$327,34 99O OKLAHOMA STP-255C(430)AG / STP-255C(431)AG 99P OKMULGEE STP-256C(044)CI □ 180205 3119304 006 \$76,24 99Q SEMINOLE STP-167B(122)PM □ 180304 2100607 004 \$21,23 99R SEMINOLE STP-167B(122)PM □ 180304 2100607 005 \$84,74 99S SEMINOLE STP-267C(045)SS □ 180033 2891104 004 \$48,23	99H	MCCLAIN	NHPPI-3500-(074)PM		190013	2722004	003	\$1,071,974.84
99K MCINTOSH CIRB-246C(039)RB	991	MCCLAIN	NHPPI-3500-(074)PM		190013	2722004	004	-\$900.00
99L MCINTOSH NHPP-246N(027) I 80055 2975504 014 -\$25,60 99M OKFUSKEE STP-254C(035) I 70132 2891904 010 \$17,62 99N OKLAHOMA NHPPI-3500-(066)FP I 80139 2789704 020 \$327,34 99O OKLAHOMA STP-255C(430)AG / STP-255C(431)AG I 80293 3110204 010 \$95,78 99P OKMULGEE STP-256C(044)CI I 80304 2100607 004 \$76,24 99Q SEMINOLE STP-167B(122)PM I 80304 2100607 004 \$21,28 99S SEMINOLE STP-167B(122)PM I 80033 2891104 004 \$48,23 99S SEMINOLE STP-267C(045)SS I 80033 2891104 004 \$48,23	99J	MCCLAIN	STP-244D(066)CI		190179	3011104	003	\$120,694.80
99M OKFUSKEE STP-254C(035) □ 170132 2891904 010 \$17,64 99N OKLAHOMA NHPPI-3500-(066)FP □ 180139 2789704 020 \$327,34 99O OKLAHOMA STP-255C(430)AG / □ 180293 3110204 010 \$95,78 99P OKMULGEE STP-256C(044)CI □ 180205 3119304 006 \$76,24 99Q SEMINOLE STP-167B(122)PM □ 180304 2100607 004 \$21,28 99R SEMINOLE STP-167B(122)PM □ 180304 2100607 005 \$84,74 99S SEMINOLE STP-267C(045)SS □ 180033 2891104 004 \$48,23	99K	MCINTOSH	CIRB-246C(039)RB		180201	2850204	002	\$97,470.00
99N OKLAHOMA NHPPI-3500-(066)FP Image: 180139 2789704 020 \$327,34 99O OKLAHOMA STP-255C(430)AG / STP-255C(431)AG Image: 180293 3110204 010 \$95,78 99P OKMULGEE STP-256C(044)CI Image: 180205 3119304 006 \$76,24 99Q SEMINOLE STP-167B(122)PM Image: 180304 2100607 004 \$21,28 99R SEMINOLE STP-167B(122)PM Image: 180304 2100607 005 \$84,74 99S SEMINOLE STP-267C(045)SS Image: 180033 2891104 004 \$48,23	99L	MCINTOSH	NHPP-246N(027)		180055	2975504	014	-\$25,602.32
990 OKLAHOMA STP-255C(430)AG / STP-255C(431)AG 99P OKMULGEE STP-256C(044)CI	99M	OKFUSKEE	STP-254C(035)		170132	2891904	010	\$17,646.00
STP-253C(430)AG7 STP-255C(431)AG 99P OKMULGEE STP-256C(044)CI Image: STP-256C(044)CI Image: STP-256C(044)CI Image: STP-256C(044)CI Image: STP-256C(044)CI Image: STP-256C(044)CI Image: STP-256C(045)CI	99N	OKLAHOMA	NHPPI-3500-(066)FP		180139	2789704	020	\$327,349.98
99Q SEMINOLE STP-167B(122)PM I 80304 2100607 004 \$21,26 99R SEMINOLE STP-167B(122)PM I 80304 2100607 005 \$84,74 99S SEMINOLE STP-267C(045)SS I 80033 2891104 004 \$48,25	990	OKLAHOMA	` ,		180293	3110204	010	\$95,785.07
99R SEMINOLE STP-167B(122)PM □ 180304 2100607 005 \$84,74 99S SEMINOLE STP-267C(045)SS □ 180033 2891104 004 \$48,25	99P	OKMULGEE	STP-256C(044)CI		180205	3119304	006	\$76,248.40
99S SEMINOLE STP-267C(045)SS □ 180033 2891104 004 \$48,23	99Q	SEMINOLE	STP-167B(122)PM		180304	2100607	004	\$21,285.69
576 525 577-207C(045)55	99R	SEMINOLE	STP-167B(122)PM		180304	2100607	005	\$84,745.00
99T TULSA STP-272C(259)IG 🗆 190099 3254104 003 \$12,14	99S	SEMINOLE	STP-267C(045)SS		180033	2891104	004	\$48,256.82
	99T	TULSA	STP-272C(259)IG		190099	3254104	003	\$12,144.15
99U WOODWARD CIRB-177C(113)RB 🗆 190064 2740704 004 \$1,453,8	99U	WOODWARD	CIRB-177C(113)RB		190064	2740704	004	\$1,453,837.80

21 \$4,547,371.87

Project	STP-205B(076)PM / AC	NHPPI-4000(061)PM				AGENDA ITEM	
Number:				Contract ID:	190100	99A	
Contractor:	FRONTIER BRIDGE, I	NC.		Job Piece No.:	30998(04)	J J 1 1	
			Highway No.:	SH-6			
Designer:	OKLA. DEPT. OF TRANSPORTATION			Div. / County.:	05 / BECKHAM		
Description:		N, SURFACE, BRIDGE, AND APPROACHES I-40B/SH-6: I-40B, FROM 1.1 MI N NEAR SAYRE. SH-6, OVER I-40, 1.6 MILES SOUTH OF I-40B IN ELK CITY. GTH = 1.141 MILES					
Contract Amount:	\$28,621,809.91	Funds Available:	\$2	28,767,645.83	Funds Paid(%):	67%	
Change Order	5	Original Time Used:		38%	Revised Time Used:	38%	

Request approval of Change Order No. 5 for an additional appropriation in the amount of \$106,720.00.

Site Requirement: This change provides payment for the overrun of the solid slab sodding pay item required to ensure adequate permanent erosion control on all disturbed areas of the project due to additional disturbances being anticipated.

 OVERRUN ITEM
 \$106,720.00

 Solid Slab Sodding (Estimated)
 58,000.00 SY
 \$1.84 /SY
 \$106,720.00

		Ci	LANGE ORDER ACT	TOTAL		
ORDER NO.	(+) Overrun (-) Underrun Amount (S)	%	Appropriated Amount (S)	%	Supplemental Agreement Amount(S)	%
1	\$0.00	0.00%	\$0.00	0.00%	\$0.00	0.00%
2	\$45,282.00	0.16%	\$45,282.00	0.16%	\$40,132.00	0.14%
3	\$0.00	0.00%	\$0.00	0.00%	\$0.00	0.00%
4	\$100,553.92	0.35%	\$100,553.92	0.35%	\$100,553.92	0.35%
5	\$106,720.00	0.37%	\$106,720.00	0.37%	\$0.00	0.00%
OTAL	\$252,555.92	0.88%	\$252,555.92	0.88%	\$140,685.92	0.49%

Project	STP-112D(078)CI					AGENDA ITEM
Number:	The second of th			Contract ID:	180260	99B
Contractor :	H & H BRIDGE COMP	ANY		Job Piece No.:	24821(04)	33 D
				Highway No.:	COUNTY ROA	D(NS-4050)
Designer:	GUY ENGINEERING SERVICES, INC.			Div. / County.:	02 / CHOCTAW	
Description:		ACHES COUNTY ROA S NORTH OF US-70 NE				K, 4.7
Contract Amount:	\$5,366,503.67	Funds Available:	\$	5,400,150.61	Funds Paid(%):	47%
Change Order	2	Original Time Used:		78%	Revised Time Used:	78%

Request approval of Change Order No. 2 for a supplemental agreement and an additional appropriation in the amount of \$283,766.00.

Site Requirement: This change provides payment for the rock excavation pay item required to excavate additional rock all the way to the planned grades due to positive evaluation of the first 600 cubic yards excavated as outlined on Change Order No. 1. The excavated rock will be first used as material for the riprap pay item and then any additional rock will be used to protect 1:2 backslopes. This change alters the method of measurement for the riprap pay item from measured to plan quantity. This change extends the contract time one-hundred days to complete this additional work.

NEW ITEM						\$283,766.00
Rock Excavation			8,107.6	0 CY	\$35.00 /CY	\$283,766.0
		CH	IANGE ORDER ACT	IONS		
CHANGE ORDER NO.	(+) Overrun (-) Underrun Amount (S)	%	Appropriated Amount (S)	%	Supplemental Agreement Amount(S)	%
1	\$33,646.94	0.63%	\$33,646.94	0.63%	\$33,646.94	0.63%
2	\$283,766.00	5.29%	\$283,766.00	5.29%	\$283,766.00	5.29%

\$317,412.94

\$317,412.94

TOTAL

5.91%

5.91%

5.91%

\$317,412.94

Project	SBR-4400(056)SB				AGENDA ITEM
Number:			Contract ID:	190344	99C
Contractor:	BUILT RIGHT CONST	UILT RIGHT CONSTRUCTION, LLC		33886(04)	7,70
			Highway No.:	I-44	4
Designer:	ATKINS		Div. / County.:	07 / COM.	ANCHE
Description:		ATION I-44: OVER FOR LAWTON. PROJECT LE		RAILROAD, 1.8 MILES	3
Contract Amount:	\$994,388.50	Funds Available:	\$1,080,698.50	Funds Paid(%):	98%
Change Order	3	Original Time Used:	85%	Revised Time Used:	85%

Request approval of Change Order No. 3 for an additional appropriation in the amount of \$100,000.00.

Site Requirement: This change provides payment for the early completion incentive earned by the contractor for achieving substantial completion on Milestone No. 1 prior to the time allowed in the contract.

NEW ITEM						\$100,000.00
Incentive for Ear	ly Completion (Milestone N	o. 1)	1.0	00 LSUM	\$100,000.00 /LSUM	\$100,000.00
		CH	IANGE ORDER ACT	TIONS		
CHANGE ORDER NO.	(+) Overrun (-) Underrun Amount (S)	%	Appropriated Amount (S)	%	Supplemental Agreement Amount(S)	%
1	\$16,560.00	1.67%	\$16,560.00	1.67%	\$0.00	0.00%
2	\$69,750.00	7.01%	\$69,750.00	7.01%	\$69,750.00	7.01%
2	00 000 0012	10.06%	\$100,000,00	10.06%	\$0.00	0.00%

\$186,310.00

TOTAL

\$186,310.00

18.74%

18,74%

\$69,750.00

7.01%

Project	STP-219B(054)SS	ГР-219B(054)SS				AGENDA ITEM	
Number:					170254	99D	
Contractor:	MANHATTAN ROAD & BRIDGE COMPANY		Job	Piece No.:	27925(04)	,,, D	
				hway No.:	SH-4	18	
Designer:	CEC CORPORATION	CEC CORPORATION			08 / CREEK		
Description:		OACHES SH-48: OVER C ON NEAR MANNFORD. I				THE	
Contract Amount:	\$8,683,795.40	Funds Available:	\$9,37	75,961.88	Funds Paid(%):	96%	
Change Order	5	Original Time Used:		107%	Revised Time Used:	104%	

Request approval of Change Order No. 5 for a supplemental agreement and an additional appropriation in the amount of \$15,431.50.

Site Requirement: This change provides payment for the additional work required to repair a newly installed section of guardrail that was damaged by an unknown vehicle prior to completion of the project. The funding for this work will be non-participating in nature.

NEW ITEMS (NON-PARTICIPATING)			\$15,431.50
Beam Guardrail W-Beam Single	500.00 LF	\$23.87 /LF	\$11,935.00
Guardrail End Treatment (31")	1.00 EA	\$3,496.50 /EA	\$3,496.50

		CHANGE ORDER ACTIONS Supplemental									
ORDER NO.	(+) Overrun (-) Underrun Amount (S)	%	Appropriated Amount (S)	%	Agreement Amount(S)	%					
1	\$302,912.48	3.49%	\$302,912.48	3.49%	\$302,912.48	3.49%					
2	\$23,793.50	0.27%	\$23,793.50	0.27%	\$9,100.00	0.10%					
3	\$63,900.00	0.74%	\$63,900.00	0.74%	\$63,900.00	0.74%					
4	\$301,560.50	3.47%	\$301,560.50	3.47%	\$0.00	0.00%					
5	\$15,431.50	0.18%	\$15,431.50	0.18%	\$15,431.50	0.18%					
OTAL	\$707,597.98	8.15%	\$707,597.98	8.15%	\$391,343.98	4.51%					

Project	STP-120C(133)PM				AGENDA ITEM	
Number:	The state of the s		Contract ID:	200009	99E	
Contractor:	SEWELL BROS., INC.		Job Piece No.:	24145(10)	22.17	
			Highway No.:	SH-:	54	
Designer:	C.H. GUERNSEY & CO	OMPANY	Div. / County.:	05 / CU:	05 / CUSTER	
Description:		DRAIN, SURFACE, AND EROSION SH-54: FROM SH-33, EXTEND SOUTH NEAR . PROJECT LENGTH = 4.771 MILES				
Contract Amount:	\$6,518,011.89	Funds Available:	\$6,518,011.89	Funds Paid(%):	3%	
Change Order	1	Original Time Used:	2%	Revised Time Used:	2%	

Request approval of Change Order No. 1 for a supplemental agreement and an additional appropriation in the amount of \$342,224.74.

Engineering: This change provides payment for the overrun of the solid slab sodding and reinforcing steel pay items due to an underestimation of the planned quantities; for the additional work required to replace an existing triple pipe culvert end treatment due to this work being inadvertently omitted from the plans; and for the estimated additional expense to be incurred by the contractor due to the anticipated increase of the asphalt binder price index as provided for in the contract. The actual cost of the binder index will be documented on a subsequent change order.

NEW ITEMS			\$25,930.99
Construction Miscellaneous (Type EEE6 CET)	2.00 EA	\$6,105.00 /EA	\$12,210.00
Asphalt Binder Price Adjustment (Estimated)	1.00 LSUM	\$13,720.99 /LSUM	\$13,720.99
OVERRUN ITEMS			\$316,293.75
Solid Slab Sodding (Estimated)	84,000.00 SY	\$3.60 /SY	\$302,400.00
Reinforcing Steel	14,625.00 LB	\$0.95 /LB	\$13,893.75

		CH	HANGE ORDER ACT	TIONS		
CHANGE ORDER NO.	(+) Overrun (-) Underrun Amount (S)	%	Appropriated Amount (S)	%	Supplemental Agreement Amount(S)	%
1	\$342,224.74	5.25%	\$342,224.74	5.25%	\$12,210.00	0.19%
TOTAL	\$342,224.74	5,25%	\$342,224.74	5.25%	\$12,210.00	0.19%

Project	NHPP-223N(011)	HPP-223N(011)				AGENDA ITEM
Number:			Contract ID:	180045	99F	
Contractor :	THE CUMMINS CONSTRUCTION CO., INC.			Job Piece No.:	24223(04)	
	,			Highway No.:	SH-15	
Designer:	OLSSON ASSOCIATE	OLSSON ASSOCIATES			06 / ELLIS	
Description:	WIDEN, RESURFACE JUNCTION, EXTEND	, AND BRIDGE SH-15: NORTHEAST NEAR FA	FROM 6 ARGO. P	.4 MILES EAST ROJECT LENG	OF THE SH-46 TH = 4.415 MILES	
Contract Amount:	\$7,466,886.07	\$7,466,886.07 Funds Available:		7,832,570.37	Funds Paid(%):	100%
Change Order	3	Original Time Used:		120%	Revised Time Used:	99%

Request approval of Change Order No. 3 for an additional appropriation in the amount of \$221,860.00.

Engineering: This change provides payment for the overrun of the solid slab sodding pay item required to provide adequate permanent erosion control on all disturbed areas of the project due to the areas of section-line realignments and stockpiled topsoil inadvertently being omitted from the plan quantities.

 OVERRUN ITEM
 \$221,860.00

 Solid Slab Sodding
 88,744.00 SY
 \$2.50 /SY
 \$221,860.00

	CHANGE ORDER ACTIONS										
CHANGE ORDER NO.	(+) Overrun (-) Underrun Amount (S)	%	Appropriated Amount (S)	%	Supplemental Agreement Amount(S)	%					
1	\$0.00	0.00%	\$0.00	0.00%	\$0.00	0.00%					
2	\$365,684.30	4.90%	\$365,684.30	4.90%	\$0.00	0.00%					
3	\$221,860.00	2.97%	\$221,860.00	2.97%	\$0.00	0.00%					
TOTAL	\$587,544.30	7.87%	\$587,544.30	7.87%	\$0.00	0.00%					

Project	SBR-247C(025)SB				AGENDA ITEM
Number:			Contract ID:	190384	99G
Contractor: MANHATTAN ROAD & BRIDGE COM		D & BRIDGE COMPANY	Job Piece No.:	29477(04)	<i>,</i> ,,,,,,,,,,,,,,,,,,,,,,,,,,,,,,,,,,,
				SH-	58
Designer:	GARVER ENGINEER	RING	Div. / County.:	06 / MA	AJOR
Description:		TATION SH-58: OVER C AR RINGWOOD. PROJE			НЕ
Contract Amount:	\$4,150,000.00	Funds Available:	\$4,150,000.00	Funds Paid(%):	61%
Change Order	2	Original Time Used:	39%	Revised Time Used:	39%

Request approval of Change Order No. 2 for an additional appropriation in the amount of \$76,433.40.

Site Requirement: This change provides payment for the overrun of the pneumatically placed mortar and repair bridge pay items required to complete the project as specified due to discovering during construction that the bridge is more deteriorated than expected.

OVERRUN ITEMS			\$76,433.40
Pneumatically Placed Mortar	23.30 SY	\$618.00 /SY	\$14,399.40
Repair Bridge Items	63.30 SY	\$980.00 /SY	\$62,034.00

		CF	IANGE ORDER ACT	IONS		<u> </u>
CHANGE ORDER NO.	(+) Overrun (-) Underrun Amount (S)	%	Appropriated Amount (S)	%	Supplemental Agreement Amount(S)	%
2	\$76,433.40	1.84%	\$76,433.40	1.84%	\$0.00	0.00%
TOTAL	\$76,433.40	1.84%	\$76,433.40	1.84%	\$0.00	0.00%

Project	NHPPI-3500-(074)PM					AGENDA ITEM	
Number:				Contract ID:	190013	99H	
Contractor :	SILVER STAR CONSTRUCTION COMPANY,		Job Piece No.:	27220(04)	<i>))</i> 111		
	INC.				I-35/CNTY RD		
Designer:	POE & ASSOCIATES, INC.			Div. / County.:	03 / MCCLAIN		
Description:	GRADE, DRAIN, SURFACE, AND BRIDGE I-35/CNTY RD(LADD RD): I-35, FROM 3.3 MI SE OF SH-74, EXT N. CNTY RD (LADD RD), FROM 0.2 MI W OF I-35, EXT E IN GOLDSBY. PROJECT LENGTH = 0.980 MILE						
Contract Amount:	\$9,029,100.00	Funds Available:	\$	9,257,753.39	Funds Paid(%):	96%	
Change Order	3	Original Time Used:		112%	Revised Time Used:	96%	

Request approval of Change Order No. 3 for a supplemental agreement and an additional appropriation in the amount of \$1,071,974.84.

Site Requirement: This change provides payment for the additional work required to mill and overlay I-35 to clean up various temporary striping on the existing surface; for the utilization of rock aggregate in lieu of borrow to backfill Retaining Wall F due to the discovery of natural springs; for the additional work required to paint the retaining walls due to this work being inadvertently omitted from the plans; and for the overrun of the construction traffic control items due to the duration of the project being extended. This change extends the contract time forty-one days to complete this additional work.

NEW ITEMS			\$453,485.49
Construction Miscellaneous (Retaining Wall Painting)	3,636.00 SY	\$14.88 /SY	\$54,103.68
Construction Miscellaneous (Granular Backfill)	1,100.00 LF	\$24.64 /LF	\$27,104.00
Superpave, Type S5 (PG 76-28 OK)	2,385.00 TON	\$106,00 /TON	\$252,810.00
Cold Milling Pavement	26,955.00 SY	\$3.89 /SY	\$104,854.95
Mobilization (Asphalt Mill & Fill)	1.00 LSUM	\$14,612.86 /LSUM	\$14,612.86
OVERRUN ITEMS			\$618,489.36
Const. Zone Impact Atten.	1,299.00 SD	\$4.25 /SD	\$5,520.75
Deliver Portable Longitudinal Barrier	4,424.00 LF	\$24.00 /LF	\$106,176.00
Construction Signs 0 to 6.25 SF	31,188.00 SD	\$0.27 /SD	\$8,420.76
Construction Barricades (Type III)	6,563.00 SD	\$0.27 /SD	\$1,772.01
Wing Barricades	1,148.00 SD	\$16.00 /SD	\$18,368.00
Warning Lights (Type A)	39,588.00 SD	\$0.53 /SD	\$20,981.64
Lite Smart Workzone System-PCMS	4,153.00 SD	\$22,40 /SD	\$93,027.20
Stabilized Subgrade	543.89 SY	\$5.40 /SY	\$2,937.01
Tack Coat	2,156.00 GAL	\$2.50 /GAL	\$5,390.00
Lite Smart Workzone System-PTS	1,896.00 SD	\$12.80 /SD	\$24,268.80
Superpave, Type S3 (PG 76-28 OK)	494.40 TON	\$91.30 /TON	\$45,138.72
Superpave, Type S3 (PG 64-22 OK)	2,587.38 TON	\$71.70 /TON	\$185,515.15
Superpave, Type S4 (PG 76-28 OK)	840.00 TON	\$112.70 /TON	\$94,668.00
Removal of Asphalt Pavement	544.40 SY	\$7.80 /SY	\$4,246.32
Sawing Pavement	710.00 LF	\$2.90 /LF	\$2,059.00

		CH	IANGE ORDER ACT	IONS		
CHANGE ORDER NO.	(+) Overrun (-) Underrun Amount (S)	%	Appropriated Amount (S)	%	Supplemental Agreement Amount(S)	%
1	\$137,990.00	1.53%	\$137,990.00	1.53%	\$137,990.00	1.53%

Project	NHPPI-3500-(07	4)PM				
Number:			Contract ID:	190013		
CHANGE ORDER NO.	(+) Overrun (-) Underrun Amount (S)	%	Appropriated Amount (S)	%	Supplemental Agreement Amount(S)	%
2	\$90,663.39	1.00%	\$90,663.39	1.00%	\$25,281.25	0.28%
3	\$1,071,974.84	11.87%	\$1,071,974.84	11.87%	\$453,485.49	5.02%
4	-\$900.00	-0.01%	\$0.00	0.00%	\$0.00	0.00%
TOTAL	\$1,299,728.23	14.39%	\$1,300,628.23	14.40%	\$616,756.74	6.83%

Project	NHPPI-3500-(074)PM	NHPPI-3500-(074)PM				AGENDA ITEM
Number:				Contract ID:	190013	991
Contractor :	SILVER STAR CONST	LVER STAR CONSTRUCTION COMPANY,			27220(04)	751
	INC.	NC.			I-35/CN7	'Y RD
Designer:	POE & ASSOCIATES,	POE & ASSOCIATES, INC.			03 / MCC	CLAIN
Description:		FACE, AND BRIDGE I-: FY RD (LADD RD), FRO 0.980 MILE				
Contract Amount:	\$9,029,100.00	Funds Available:	9,257,753.39	Funds Paid(%):	96%	
Change Order	4	Original Time Used:		112%	Revised Time Used:	96%

Request approval of Change Order No. 4 for a supplemental agreement resulting in an underrun to the contract in the amount of \$900.00.

Site Requirement: This change provides for the utilization of multi-polymer traffic striping to provide permanent delineation for the travelling public in lieu of the thermoplastic traffic striping as planned to be consistent with other active projects throughout the corridor. This change imposes a deduction to the contract for Panel No. 41 of Retaining Wall F due to a visible sag but was determined that it could remain in place at a reduced price.

NEW ITEMS			\$24,182.60
Traffic Stripe (Multi-Poly.) (4" Wide)	11,167.00 LF	\$0.55 /LF	\$6,141.85
Traffic Stripe (Multi-Poly.) (6" Wide)	17,634.00 LF	\$0.85 /LF	\$14,988.90
Traffic Stripe (Multi-Poly.) (8" Wide)	1,553.00 LF	\$1.05 /LF	\$1,630.65
Traffic Stripe (Multi-Poly) (12" Wide)	401.00 LF	\$1.60 /LF	\$641.60
Traffic Stripe (Multi-Poly.) (24" Wide)	90.00 LF	\$5.30 /LF	\$477.00
Traffic Stripe (Multi-Poly.) (Arrows)	4.00 EA	\$133.00 /EA	\$532.00
Traffic Stripe (Multi-Poly.) (Symbols)	14.00 EA	\$47.90 /EA	\$670.60
Adj. for Non-Conforming Matls. (Panel 41 / Rtng. Wall F)	1.00 LSUM	-\$900.00 /LSUM	-\$900.00
UNDERRUN ITEMS			-\$25,082.60
Traffic Stripe (Plastic) (4" Wide)	-11,167.00 LF	\$0.55 /LF	-\$6,141.85
Traffic Stripe (Plastic) (6" Wide)	-17,634.00 LF	\$0.85 /LF	-\$14,988.90
Traffic Stripe (Plastic) (8" Wide)	-1,553.00 LF	\$1.05 /LF	-\$1,630.65
Traffic Stripe (Plastic) (12" Wide)	-401.00 LF	\$1.60 /LF	-\$641.60
Traffic Stripe (Plastic) (24" Wide)	-90.00 LF	\$5.30 /LF	-\$477.00
Traffic Stripe (Plastic) (Arrows)	-4.00 EA	\$133.00 /EA	-\$532.00
Traffic Stripe (Plastic) (Symbols)	-14.00 EA	\$47.90 /EA	-\$670.60

	CHANGE ORDER ACTIONS										
CHANGE ORDER NO.	(+) Overrun (-) Underrun Amount (S)	%	Appropriated Amount (S)	%	Supplemental Agreement Amount(S)	%					
1	\$137,990.00	1.53%	\$137,990.00	1.53%	\$137,990.00	1.53%					
2	\$90,663.39	1.00%	\$90,663.39	1.00%	\$25,281.25	0.28%					
3	\$1,071,974.84	11.87%	\$1,071,974.84	11.87%	\$453,485.49	5.02%					
4	-\$900.00	-0.01%	\$0.00	0.00%	\$0.00	0.00%					
COTAL	\$1,299,728.23	14.39%	\$1,300,628.23	14.40%	\$616,756.74	6.83%					

Project	STP-244D(066)CI	TP-244D(066)CI				AGENDA ITEM
Number:		enter como an Nesso (Nesso (Ne			190179	99J
Contractor :	BRIDGECO CONTRACTORS, INC.		J	ob Piece No.;	30111(04)	270
				ighway No.:	COUNTY ROA	D (EW-130)
Designer:	MEHLBURGER BRA	MEHLBURGER BRAWLEY, INC.			03 / MCC	CLAIN
Description:		OACHES COUNTY ROA EAST OF THE US-62 JUN				
Contract Amount:	\$1,505,087.17	Funds Available:	\$1,	538,087.43	Funds Paid(%):	94%
Change Order	3	Original Time Used:		81%	Revised Time Used:	81%

Request approval of Change Order No. 3 for a supplemental agreement and an additional appropriation in the amount of \$120,694.80.

Site Requirement: This change provides payment for the negotiated settlement of a claim submitted by the contractor for the unrecoverable expenses and lost overhead incurred as a result of a delay experienced during construction. The contractor was delayed for twenty days due to two utilities failing to be relocated which prevented the contractor from completing work. Approval of this change order will resolve all issues concerning time and money related to utility delays. Funding for this claim will be non-participating in nature.

NEW ITEM (NON-PARTICIPATING)

\$120,694.80

Negotiated Settle	ement of Contr's Claim		1.0	00 LSUM	\$120,694.80 /LSUM	\$120,694.80
		СН	ANGE ORDER ACT	TIONS		
CHANGE ORDER NO.	(+) Overrun (-) Underrun Amount (S)	%	Appropriated Amount (S)	%	Supplemental Agreement Amount(S)	%
1	\$0.00	0.00%	\$0.00	0.00%	\$0.00	0.00%
2	-\$500.00	-0.03%	\$0.00	0.00%	\$0.00	0.00%
3	\$120,694.80	8.02%	\$120,694.80	8.02%	\$120,694.80	8.02%
4	\$33,000.26	2.19%	\$33,000.26	2.19%	\$0.00	0.00%
TOTAL	\$153,195.06	10.18%	\$153,695.06	10.21%	\$120,694.80	8.02%

Project	CIRB-246C(039)RB	CIRB-246C(039)RB				AGENDA ITEM
Number:				Contract ID:	180201	99K
Contractor:	APAC-CENTRAL, INC.		Job Piece No.:	28502(04)	<i>33</i> 11	
				Highway No.:	COUNTY	ROAD
Designer:	MKEC ENGINEERING CONSULTANTS			Div. / County.:	01 / MCINTOSH	
Description:		SURFACE COUNTY R SOUTH THEN WEST N				
Contract Amount:	\$4,099,771.00	Funds Available:	54,099,771.00	Funds Paid(%):	76%	
Change Order	2	Original Time Used:		138%	Revised Time Used:	138%

Request approval of Change Order No. 2 for a supplemental agreement and an additional appropriation in the amount of \$97,470.00.

Site Requirement: This change provides payment for the additional work required to remove unsuitable subgrade material during patching operations and replace with surge rock encapsulated in geogrid reinforcement.

NEW ITEMS			\$97,470.00
Geogrid Reinforcement	4,500.00 SY	\$4.17 /SY	\$18,765.00
Type I Plain Riprap (Surge Rock)	2,700.00 TON	\$29.15 /TON	\$78,705.00

	CHANGE ORDER ACTIONS										
CHANGE ORDER NO.	(+) Overrun (-) Underrun Amount (S)	%	Appropriated Amount (S)	%	Supplemental Agreement Amount(S)	%					
2	\$97,470.00	2.38%	\$97,470.00	2.38%	\$97,470.00	2.38%					
ГОТАL	\$97,470.00	2.38%	\$97,470.00	2.38%	\$97,470.00	2.38%					

Project	NHPP-246N(027)	HPP-246N(027)				AGENDA ITEM
Number:					180055	99L
Contractor :	KOSS CONSTRUCTIO	OSS CONSTRUCTION COMPANY &			29755(04)	7711
	SUBSIDIARY	UBSIDIARY			US-	69
Designer:	OKLA. DEPT. OF TRA	OKLA. DEPT. OF TRANSPORTATION			01 / MCINTOSH	
Description:		LITATION (ASPHALT) AR EUFAULA. PROJEC				LINE,
Contract Amount:	\$24,507,964.30	Funds Available: \$27,298,4		7,298,448.04	Funds Paid(%):	99%
Change Order	14	Original Time Used:		145%	Revised Time Used:	96%

Request approval of Change Order No. 14 for a supplemental agreement resulting in an underrun to the contract in the amount of \$25,602.32.

Site Requirement: This change provides for the additional work required to lay the stone-matrix asphalt at the proper temperature due to being placed during colder months. This change provides for the unrecoverable expenses and lost overhead incurred by the contractor due to the significant underrun of the traffic bound surface course pay item. This change extends the contract time and milestone time twenty-three days due to weather related delays that impacted the critical work path.

NEW ITEMS			\$104,329.81
Traffic Bound Surface Course Type E (Lost Overhead)	17,320.12 TON	\$1.78 /TON	\$30,829.81
Construction Miscellaneous (Heaters for SMA)	1.00 LSUM	\$73,500.00 /LSUM	\$73,500.00
UNDERRUN ITEM			-\$129,932.13
Traffic Bound Surface Course Type E	-7.320.12 TON	\$17.75 /TON	-\$129,932.13

		C	HANGE ORDER ACT	IONS		
CHANGE ORDER NO.	(+) Overrun (-) Underrun Amount (S)	%	Appropriated Amount (S)	%	Supplemental Agreement Amount(S)	%
1	\$1,158,915.80	4.73%	\$1,158,915.80	4.73%	\$18,688.00	0.08%
2	\$56,653.06	0.23%	\$56,653.06	0.23%	\$0.00	0.00%
3	\$71,285.23	0.29%	\$71,285.23	0.29%	\$0.00	0.00%
4	\$628,258.18	2.56%	\$628,258.18	2.56%	\$0.00	0.00%
5	\$31,526.01	0.13%	\$31,526.01	0.13%	\$31,526.01	0.13%
6	\$0.00	0.00%	\$0.00	0.00%	\$0.00	0.00%
7	\$440,012.88	1.80%	\$440,012.88	1.80%	\$0.00	0.00%
8	\$346,383.12	1.41%	\$346,383.12	1.41%	\$0.00	0.00%
9	\$0.00	0.00%	\$0.00	0.00%	\$0.00	0.00%
10	\$57,449.46	0.23%	\$57,449.46	0.23%	\$57,449.46	0.23%
11	-\$2.00	0.00%	\$0.00	0.00%	\$0.00	0.00%
12	-\$0,50	0.00%	\$0.00	0.00%	\$0.00	0.00%
13	-\$0.70	0.00%	\$0.00	0.00%	\$0.00	0.00%
14	-\$25,602.32	-0.10%	\$0.00	0.00%	\$0.00	0.00%
OTAL	\$2,764,878.22	11.28%	\$2,790,483.74	11.39%	\$107,663.47	0.44%

Project	STP-254C(035)	STP-254C(035)				AGENDA ITEM
Number:		30.000 to 0.000 to 0.			170132	99M
Contractor :	TREAS CONSTRUCTION, INC.			Job Piece No.:	28919(04)	33111
					SH-4	18
Designer:	TETRA TECH	TETRA TECH			03 / OKFUSKEE	
Description:		DACHES SH-48: OVER V ND 6.5 MILES NORTH (TH =
Contract Amount:	\$3,416,591.36	Funds Available:	\$	3,656,162.99	Funds Paid(%):	99%
Change Order	10	Original Time Used:		151%	Revised Time Used:	100%

Request approval of Change Order No. 10 for a supplemental agreement and an additional appropriation in the amount of \$17,646.00.

Site Requirement: This change provides payment for the additional work required to repair erosion damage caused by heavy rainfall after substantial completion of the project.

NEW ITEMS		· · · · · · · · · · · · · · · · · · ·	\$10,500.00
Mobilization (Remobilization for Riprap)	1.00 LSUM	\$2,500.00 /LSUM	\$2,500.00
Mobilization (Remobilization for Sod)	1.00 LSUM	\$8,000.00 /LSUM	\$8,000.00
OVERRUN ITEMS			\$7,146.00
Solid Slab Sodding	2,000.00 SY	\$1.12 /SY	\$2,240.00
Type I Plain Riprap	100.00 TON	\$49.06 /TON	\$4,906.00

		CH	HANGE ORDER ACT	IONS		
CHANGE ORDER NO.	(+) Overrun (-) Underrun Amount (S)	%	Appropriated Amount (S)	%	Supplemental Agreement Amount(S)	%
1	\$0.00	0.00%	\$0.00	0.00%	\$0.00	0.00%
2	\$26,953.07	0.79%	\$26,953.07	0.79%	\$0.00	0.00%
3	\$31,966.30	0.94%	\$31,966.30	0.94%	\$2,829.40	0.08%
4	\$3,648.00	0.11%	\$3,648.00	0.11%	\$3,648.00	0.11%
5	\$1,200.00	0.04%	\$1,200.00	0.04%	\$1,200.00	0.04%
6	\$0.00	0.00%	\$0.00	0.00%	\$0.00	0.00%
7	\$0.00	0.00%	\$0.00	0.00%	\$0.00	0.00%
8	\$76,459.55	2.24%	\$76,459.55	2.24%	\$0.00	0.00%
9	\$99,344.71	2.91%	\$99,344.71	2.91%	\$53,723.50	1.57%
10	\$17,646.00	0.52%	\$17,646.00	0.52%	\$10,500.00	0.31%
TOTAL	\$257,217.63	7.53%	\$257,217.63	7.53%	\$71,900.90	2.10%

Project	NHPPI-3500-(066)FP		500 LT.		AGENDA ITEM
Number:		Control of the contro		180139	99N
Contractor :	SHERWOOD CONSTRUCTION CO., INC.		Job Piece No.:	27897(04)	2211
			Highway No.:	I-35	5
Designer:	OLSSON ASSOCIATI	ES	Div. / County.:	04 / OKLAHOMA	
Description:		DACHES I-35: OVER DE IN OKLAHOMA CITY.			IE
Contract Amount:	\$29,200,520.28	Funds Available:	\$31,766,736.80	Funds Paid(%):	95%
Change Order	20	Original Time Used:	99%	Revised Time Used:	73%

Request approval of Change Order No. 20 for a supplemental agreement and an additional appropriation in the amount of \$327,349.98.

Site Requirement: This change provides payment for the overrun of the cold milling and asphalt surfacing pay items required to resurface the portion of Bryant Ave. that falls within the project limits due to it being significantly deteriorated; and for the bridge deck repair pay item required to maintain the northbound I-35 bridge over 63rd street during construction. This change imposes a unit price reduction for that portion of the cold milling pay item in excess of 125% of the contract amount due to the significant overrun of this major item of work. This change extends the contract time and milestone time eight days to complete this additional work.

NEW ITEMS			\$169,197.66
Cold Milling Pavement (Reclassified)	21,870.00 SY	\$5.67 /SY	\$124,002.90
Class C Bridge Deck Repair	54.00 SY	\$836.94 /SY	\$45,194.76
OVERRUN ITEM			\$172,360.80
Superpave, Type S4 (PG 64-22 OK)	2,220.00 TON	\$77.64 /TON	\$172,360.80
UNDERRUN ITEM			-\$14,208.48
Cold Milling Pavement	-1,012.00 SY	\$14.04 /SY	-\$14,208.48

Cold Milling Pavement		-1,012.0	-1,012.0051		-\$14,200.40	
		Cl	HANGE ORDER ACT	IONS		
CHANGE ORDER NO.	(+) Overrun (-) Underrun Amount (S)	%	Appropriated Amount (S)	%	Supplemental Agreement Amount(S)	%
1	\$0.00	0.00%	\$0.00	0.00%	\$0.00	0.00%
3	\$0.00	0.00%	\$0.00	0.00%	\$0.00	0.00%
4	\$0.00	0.00%	\$0.00	0.00%	\$0.00	0.00%
5	\$24,804.92	0.08%	\$24,804.92	0.08%	\$24,804.92	0.08%
6	\$1,285,239.02	4.40%	\$1,285,239.02	4.40%	\$1,285,239.02	4.40%
7	\$814,836.89	2.79%	\$814,836.89	2.79%	\$814,836.89	2.79%
8	-\$6,042.85	-0.02%	\$0.00	0.00%	\$0.00	0.00%
9	-\$10,477.60	-0.04%	\$0.00	0.00%	\$0.00	0.00%
10	-\$14,373.29	-0.05%	\$0.00	0.00%	\$0.00	0.00%
11	\$0.00	0.00%	\$0.00	0.00%	\$0.00	0.00%
12	-\$8,075.77	-0.03%	\$0.00	0.00%	\$0.00	0.00%
13	\$83,892.47	0.29%	\$83,892.47	0.29%	\$46,738.07	0.16%
14	\$38,817.60	0.13%	\$38,817.60	0.13%	\$0.00	0.00%
15	\$156,148.14	0.53%	\$156,148.14	0.53%	\$156,148.14	0.53%
16	\$149,652.35	0.51%	\$149,652.35	0.51%	\$30,109.65	0.10%
17	-\$7,596.22	-0.03%	\$0.00	0.00%	\$0.00	0.00%

Project Number:	NHPPI-3500-(06	IPPI-3500-(066)FP		Contract ID:	180139	
CHANGE ORDER NO.	(+) Overrun (-) Underrun Amount (S)	%	Appropriated Amount (S)	%	Supplemental Agreement Amount(S)	%
18	\$12,711.79	0.04%	\$12,711.79	0.04%	\$12,711.79	0.04%
19	\$113.34	0.00%	\$113.34	0.00%	\$113.34	0.00%
20	\$327,349.98	1.12%	\$327,349.98	1.12%	\$169,197.66	0.58%
TOTAL	\$2,847,000.77	9.75%	\$2,893,566.50	9.91%	\$2,539,899.48	8.70%

Project	STP-255C(430)AG / ST	P-255C(431)AG				AGENDA ITEM
Number:		Park 1 31 80		Contract ID:	180293	990
Contractor:	CROSSLAND HEAVY	ROSSLAND HEAVY CONTRACTORS INC.		Job Piece No.:	31102(04)	
				Highway No.:	CITY ST	REET
Designer:	HUITT-ZOLLARS INC			Div. / County.:	04 / OKLAHOMA	
Description:		FACE, AND SIDEWAL 74, EXTEND EAST IN T				
Contract Amount:	\$3,954,000.00	954,000.00 Funds Available: \$4,745,764.34 Fund				100%
Change Order	10	Original Time Used:		128%	Revised Time Used:	99%

Request approval of Change Order No. 10 for a supplemental agreement and an additional appropriation in the amount of \$95,785.07.

Site Requirement: This change provides payment for the overrun of the dowel-jointed concrete pavement pay items required to complete the project as specified due to the quantity for street returns and pavement under the curb being inadvertently omitted when originally added on Change Order No. 1; and for the additional construction traffic control required to complete the project as specified due to delays caused by utility delays. This change documents the underrun of the unclassified borrow pay items due to the item not being needed to complete the project.

NEW ITEMS			\$6,000.00
Construction Traffic Control (Additional) - JP# 31102(04)	1.00 LSUM	\$3,000.00 /LSUM	\$3,000.00
Construction Traffic Control (Additional) - JP# 31597(04)	1.00 LSUM	\$3,000.00 /LSUM	\$3,000.00
OVERRUN ITEM			\$61,229.40
P.C. Concrete for Pavement	373.35 CY	\$164.00 /CY	\$61,229.40
UNDERRUN ITEMS			-\$41,006.00
Unclassified Borrow - JP#31597(04)	-1,436.00 CY	\$14.50 /CY	-\$20,822.00
Unclassified Borrow - JP#31102(04)	-1,392.00 CY	\$14.50 /CY	-\$20,184.00
OVERRUN OF PREVIOUSLY ESTABLISHED C/O ITEMS			\$69,561.68
Dowel Jointed P.C.C. Pavt. (Placement) - JP# 31102(04)	1,117.45 SY	\$25.48 /SY	\$28,472.63
Dowel Jointed P.C.C. Pavt. (Placement) - JP# 31597(04)	1,612.60 SY	\$25.48 /SY	\$41,089.05

					Supplemental	
ORDER NO.	(+) Overrun (-) Underrun Amount (S)	%	Appropriated Amount (S)	%	Agreement Amount(S)	%
1	\$172,837.08	4.37%	\$172,837.08	4.37%	\$172,837.08	4.37%
2	\$128,368.75	3.25%	\$128,368.75	3.25%	\$128,368.75	3.25%
3	\$2,030.00	0.05%	\$2,030.00	0.05%	\$2,030.00	0.05%
4	\$10,920.60	0.28%	\$10,920.60	0.28%	\$10,920.60	0.28%
6	\$4,684.41	0.12%	\$4,684.41	0.12%	\$4,684.41	0.12%
7	\$0.00	0.00%	\$0.00	0.00%	\$0.00	0.00%
8	\$472,923.50	11.96%	\$472,923.50	11.96%	\$0.00	0.00%
10	\$95,785.07	2.42%	\$95,785.07	2.42%	\$75,561.68	1.91%
OTAL	\$887,549.41	22.45%	\$887,549.41	22.45%	\$394,402.52	9.97%

Project	STP-256C(044)CI					AGENDA ITEM	
Number:				Contract ID:	180205	99P	
Contractor:	BECCO CONTRACTO	CCO CONTRACTORS, INC.		Job Piece No.:	31193(04)	551	
	Į,			Highway No.:	COUNTY	ROAD	
Designer:	GUY ENGINEERING S	SERVICES, INC.	Div. / County.:	01 / OKMULGEE			
Description:		SURFACE COUNTY R NTY LINE EXTEND SO E					
Contract Amount:	\$1,637,000.00	\$1,637,000.00 Funds Available: \$1,670,367.51 Funds Paid(%					
Change Order	6	Original Time Used:		392%	Revised Time Used:	368%	

Request approval of Change Order No. 6 for a supplemental agreement and an additional appropriation in the amount of \$76,248.40.

Engineering: This change provides payment for the additional work required to grade and drain a section of existing pavement adjacent to the highway due to the obliteration pay item being replaced with the milling pay item before letting to satisfy a request by the county to retain the asphalt millings which inadvertently omitted the work to restore the area. This change documents the underrun of the solid slab sodding pay item due to less quantity being needed than estimated. This change extends the contract time ninety days to complete this additional work.

NEW ITEMS			\$58,932.40
Machine Grading	2,520.00 LF	\$19.12 /LF	\$48,182.40
SWPPP Documentation and Management	1.00 LSUM	\$5,000.00 /LSUM	\$5,000.00
Construction Staking Level II	1.00 LSUM	\$2,000.00 /LSUM	\$2,000.00
Deliver Portable Longitudinal Barrier	150.00 LF	\$25.00 /LF	\$3,750.00
OVERRUN ITEMS			\$37,316.00
Removal of Asphalt Pavement	6,086.00 SY	\$6.00 /SY	\$36,516.00
Sheet Aluminum Signs	15.00 SF	\$20.00 /SF	\$300.00
2 1/2" Square Tube Post	50.00 LF	\$10.00 /LF	\$500.00
UNDERRUN ITEM			-\$20,000.00
Solid Slab Sodding	-5,000.00 SY	\$4.00 /SY	-\$20,000.00

CHANGE ORDER ACTIONS								
CHANGE ORDER NO.	(+) Overrun (-) Underrun Amount (S)	%	Appropriated Amount (S)	%	Supplemental Agreement Amount(S)	%		
1	\$9,102.00	0.56%	\$9,102.00	0.56%	\$0.00	0.00%		
2	\$4,749.51	0.29%	\$4,749.51	0.29%	\$4,749.51	0.29%		
3	\$2,541.00	0.16%	\$2,541.00	0.16%	\$2,541.00	0.16%		
4	\$2,600.00	0.16%	\$2,600.00	0.16%	\$2,600.00	0.16%		
5	\$14,375.00	0.88%	\$14,375.00	0.88%	\$14,375.00	0.88%		
6	\$76,248.40	4.66%	\$76,248.40	4.66%	\$58,932.40	3.60%		
OTAL	\$109,615,91	6.70%	\$109,615.91	6.70%	\$83,197.91	5.08%		

Project	STP-167B(122)PM	STP-167B(122)PM				AGENDA ITEM
Number:					180304	99Q
Contractor :	OVERLAND CORPORATION		Job Piece No.:	21006(07)	33.4	
					US-2	70
Designer:	CHIANG, PATEL & YE	ERBY, INC.		Div. / County.:	03 / SEM	NOLE
Description:		ACHES US-270: OVER THWEST OF THE US-59 E				IILES
Contract Amount:	\$11,794,403.73	\$11,794,403.73 Funds Available: \$11,937,14				46%
Change Order	4	Original Time Used:		15%	Revised Time Used:	14%

Request approval of Change Order No. 4 for a supplemental agreement and an additional appropriation in the amount of \$21,285.69.

Site Requirement: This change provides payment for the overrun of the unclassified borrow, asphalt surfacing, and CLSM backfill pay items due to various unforeseen site conditions; for the utilization of a hydraulic hammer required to excavate a particularly hard sandstone formation discovered during construction; for the bridge deck repair pay items required to complete full depth patches on the existing bridges due to the decks being more deteriorated than planned; and for the removal of bridge pay item required to remove the existing county bridge on NS 3610 which will allow for additional safety improvements at the intersection of NS 3610 and EW 1270. This change provides for the unrecoverable expenses and lost overhead incurred by the contractor due to the significant underrun of the wick drain pay item. This change extends the contract time three days to remove the existing county bridge.

NEW ITEMS			\$58,166.09
Prefabricated Wick Drain (Lost Overhead)	270,596.00 LF	\$0.04 /LF	\$10,823.84
Construction Miscellaneous (Hydraulic Hammer)	100.00 EA	\$160.91 /EA	\$16,091.00
Class C Bridge Deck Repair	2.00 SY	\$3,728.35 /SY	\$7,456.70
Class C Bridge Deck Repair	2.00 SY	\$2,342.85 /SY	\$4,685.70
Removal of Existing Bridge Structure	1.00 LSUM	\$19,108.85 /LSUM	\$19,108.85
OVERRUN ITEMS			\$71,358.00
Unclassified Borrow	5,520.80 CY	\$12.00 /CY	\$66,249.60
Superpave, Type S4 (PG 64-22 OK)	52.23 TON	\$80.00 /TON	\$4,178.40
CLSM Backfill	6.00 CY	\$155.00 /CY	\$930.00
UNDERRUN ITEM			-\$108,238.40
Prefabricated Wick Drain	-270,596.00 LF	\$0.40 /LF	-\$108,238.40

CHANGE ORDER NO.	(+) Overrun (-) Underrun Amount (S)	%	Appropriated Amount (S)	%	Supplemental Agreement Amount(S)	%
1	\$35,135.16	0.30%	\$35,135.16	0.30%	\$35,135.16	0.30%
2	\$44,664.02	0.38%	\$44,664.02	0.38%	\$44,664.02	0.38%
3	\$62,944.50	0.53%	\$62,944.50	0.53%	\$0.00	0.00%
4	\$21,285.69	0.18%	\$21,285.69	0.18%	\$21,285.69	0.18%
5	\$84,745.00	0.72%	\$84,745.00	0.72%	\$84,745.00	0.72%
FOTAL	\$248,774.37	2.11%	\$248,774.37	2.11%	\$185,829.87	1.58%

Project	STP-167B(122)PM	STP-167B(122)PM				AGENDA ITEM
Number:				Contract ID:	180304	99R
Contractor:	OVERLAND CORPORA	VERLAND CORPORATION		Job Piece No.:	21006(07)	3310
					US-2	70
Designer:	CHIANG, PATEL & YERBY, INC.			Div. / County.:	03 / SEM	INOLE
Description:		ACHES US-270: OVER THWEST OF THE US-59 E				IILES
Contract Amount:	\$11,794,403.73	\$11,794,403.73 Funds Available: \$11,937,147.41 Funds Paid(%):				46%
Change Order	5	Original Time Used:		15%	Revised Time Used:	14%

Request approval of Change Order No. 5 for a supplemental agreement and an additional appropriation in the amount of \$84,745.00.

Site Requirement: This change provides payment for the bridge deck repair pay items required to repair the existing decks on the railroad and Wewoka Creek bridges due to concerns over the decks becoming more deteriorated during construction.

NEW ITEM			\$84,745.00
Class C Bridge Deck Repair (Reclassified)	70.00 SY	\$847.45 /SY	\$59,321.50
Class C Bridge Deck Repair (Reclassified)	30.00 SY	\$847.45 /SY	\$25,423.50

	CHANGE ORDER ACTIONS									
CHANGE ORDER NO.	(+) Overrun (-) Underrun Amount (S)	%	Appropriated Amount (S)	%	Supplemental Agreement Amount(S)	%				
1	\$35,135.16	0.30%	\$35,135.16	0.30%	\$35,135.16	0.30%				
2	\$44,664.02	0.38%	\$44,664.02	0.38%	\$44,664.02	0.38%				
3	\$62,944.50	0.53%	\$62,944.50	0.53%	\$0.00	0.00%				
4	\$21,285.69	0.18%	\$21,285.69	0.18%	\$21,285.69	0.18%				
5	\$84,745.00	0.72%	\$84,745.00	0.72%	\$84,745.00	0.72%				
TOTAL	\$248,774.37	2.11%	\$248,774.37	2.11%	\$185,829.87	1.58%				

Project	STP-267C(045)SS	STP-267C(045)SS			AGENDA ITEM
Number:				180033	99S
Contractor :	TREAS CONSTRUCT	TREAS CONSTRUCTION, INC.		28911(04)	776
			Highway No.:	SH-5	56
Designer:	DEWBERRY DESIGN	N GROUP, INC.	Div. / County.:	03 / SEM	INOLE
Description:	GRADE, DRAIN, SU OF THE SH-99 INTE	RFACE, AND BRIDGE S RSECTION NEAR KONA	H-56: OVER JUMPER WA. PROJECT LENG	CREEK, 1.3 MILES E TH = 0.568 MILE	AST
Contract Amount:	\$2,976,295.58	Funds Available:	\$3,151,249.59	Funds Paid(%):	100%
Change Order	4	Original Time Used:	112%	Revised Time Used:	96%

Request approval of Change Order No. 4 for an additional appropriation in the amount of \$48,256.82.

Site Requirement: This change provides payment for the additional expense incurred by the contractor due to the increase of the asphalt binder price index as provided for in the contract.

 NEW ITEM
 \$48,256.82

 Asphalt Binder Price Adjustment
 1.00 LSUM
 \$48,256.82 /LSUM
 \$48,256.82

	CHANGE ORDER ACTIONS									
CHANGE ORDER NO.	(+) Overrun (-) Underrun Amount (S)	%	Appropriated Amount (S)	%	Supplemental Agreement Amount(S)	%				
1	\$65,944.55	2.22%	\$65,944.55	2.22%	\$65,944.55	2.22%				
2	\$9,051.87	0.30%	\$9,051.87	0.30%	\$0.00	0.00%				
3	\$99,957.59	3.36%	\$99,957.59	3.36%	\$18,676.00	0.63%				
4	\$48,256.82	1.62%	\$48,256.82	1.62%	\$0.00	0.00%				
TOTAL	\$223,210.83	7.50%	\$223,210.83	7.50%	\$84,620.55	2.84%				

Project	STP-272C(259)IG	STP-272C(259)IG				AGENDA ITEM
Number:	4				190099	99T
Contractor:	TRI-STAR CONSTRUC	TRI-STAR CONSTRUCTION, LLC		No.:	32541(04)	991
		Highwa			CITY ST	REET
Designer:	CGA ENGINEERS, IN	CGA ENGINEERS, INC.			08 / TU	LSA
Description:		DIFICATION CITY STR SOUTH MINGO ROAD,				-H =
Contract Amount:	\$1,439,272.30	Funds Available:	\$1,540,71	3.06	Funds Paid(%) :	98%
Change Order	3	Original Time Used:	113%	ó	Revised Time Used:	91%

Request approval of Change Order No. 3 for a supplemental agreement and an additional appropriation in the amount of \$12,144.15.

Site Requirement: This change provides payment for the additional manhole depth pay item required to complete the project as planned due to this pay item being inadvertently omitted from the plans; for the construction traffic control pay item required to complete the project as specified due to the additional time previously granted on Change Order No. 2; for the small structures class A concrete pay item required to place a lid on Structure No. 17 due to site conditions requiring the structure to be placed under the pavement; and for the culvert end treatment pay item required to be placed on the inlet of Structure No. 17 due to unforeseen site conditions.

NEW ITEMS			\$12,144.15
Class A Concrete, Small Structures	1.00 CY	\$1,147.27 /CY	\$1,147.27
Type A3 Culvert End Treatment	1.00 EA	\$909.60 /EA	\$909.60
Construction Traffic Control (Additional)	1.00 LSUM	\$4,250.70 /LSUM	\$4,250.70
Add'l. Depth in Manhole (6' Dia.)	11.15 VF	\$523.46 /VF	\$5,836.58

	CHANGE ORDER ACTIONS									
CHANGE ORDER NO.	(+) Overrun (-) Underrun Amount (S)	%	Appropriated Amount (S)	%	Supplemental Agreement Amount(S)	%				
1	\$101,440.76	7.05%	\$101,440.76	7.05%	\$101,382.74	7.04%				
2	\$0.00	0.00%	\$0.00	0.00%	\$0.00	0.00%				
3	\$12,144.15	0.84%	\$12,144.15	0.84%	\$7,893.45	0.55%				
ΓΟΤΑL	\$113,584.91	7.89%	\$113,584.91	7.89%	\$109,276.19	7.59%				

Project	CIRB-177C(113)RB	Q ^{1/4} ()			AGENDA ITEM
Number:			Contract ID:	190064	99U
Contractor:	THE CUMMINS CONSTRUCTION CO., INC. Job Piece No.:		27407(04)	770	
			Highway No.:	COUNTY ROAL	D (QUINLAN
Designer:	CED #8		Div. / County.:	06 / WOOI	OWARD
Description:		OF THE US-412 JUNCT		INLAN ROAD): FROM 4 THEAST NEAR QUINL	
Contract Amount:	\$6,342,476.10	Funds Available:	\$6,541,933.47	Funds Paid(%):	0%
Change Order	4	Original Time Used:	0%	Revised Time Used:	0%

Request approval of Change Order No. 4 for a supplemental agreement and an additional appropriation in the amount of \$1,453,837.80.

Site Requirement: This change provides payment for the additional work required to reconstruct portions of the newly constructed subgrade and asphalt base course which have failed during construction.

NEW ITEMS			\$259,720.00
Unclassified Borrow (Reclassified)	11,880.00 CY	\$9.00 /CY	\$106,920.00
Mobilization (Additional)	1.00 LSUM	\$115,000.00 /LSUM	\$115,000.00
Construction Staking Level II (Additional)	1.00 LSUM	\$22,000.00 /LSUM	\$22,000.00
Construction Traffic Control (Additional)	1.00 LSUM	\$15,800.00 /LSUM	\$15,800.00
OVERRUN ITEMS			\$1,194,117.80
Unclassified Excavation	14,850.00 CY	\$6.35 /CY	\$94,297.50
Subgrade, Method B	44,550.00 SY	\$1.55 /SY	\$69,052.50
Processing Existing Base & Surface, Method D	17,767.00 LF	\$7.10 /LF	\$126,145.70
Superpave, Type S3(PG 64-22 OK)	9,148.00 TON	\$86.70 /TON	\$793,131.60
Superpave, Type S4(PG 64-22 OK)	1,165.00 TON	\$95.70 /TON	\$111,490.50

		СН	ANGE ORDER ACT	IONS		
CHANGE ORDER NO.	(+) Overrun (-) Underrun Amount (S)	%	Appropriated Amount (S)	%	Supplemental Agreement Amount(S)	%
1	\$96,702.20	1.52%	\$96,702.20	1.52%	\$96,702.20	1.52%
2	\$24,917.06	0.39%	\$24,917.06	0.39%	\$24,917.06	0.39%
3	\$77,838.11	1.23%	\$77,838.11	1.23%	\$0.00	0.00%
4	\$1,453,837.80	22.92%	\$1,453,837.80	22.92%	\$259,720.00	4.09%
TOTAL	\$1,653,295.17	26.07%	\$1,653,295.17	26.07%	\$381,339.26	6.01%

STATEMENT OF OVERRUNS AND UNDERRUNS ON PROJECTS APPROVED BY THE CONSTRUCTION DIVISION FOR FINAL PAYMENT THE MONTH OF JUNE, 2020

Drainet	County Name	Contract Amount Amount Paid		Overrun	Underrun	Percent
						Overrun Explanation of Overrun or 10% or more Underrun
CIRB-143C(091)RB	LOVE	\$6,583,798.11	\$6,634,419.50	\$50,621.39	\$0.00	0.77% Flood repair
CIRB-212D(037)RB	CHOCTAW	\$157,414.16	\$140,429.89	\$0.00	(\$16,984.27)	0.00%
HSIPG-238C(041)AD	KIOWA	\$836,299.75	\$862,782.68	\$26,482.93	\$0.00	3.17% Overrun paving
MC-256N(053)	OKMULGEE	\$1,250,044.00	\$1,215,752.46	\$0.00	(\$34,291.54)	0.00%
MC-267C(079)	SEMINOLE	\$402,530.00	\$391,532.71	\$0.00	(\$10,997.29)	0.00%
NHPPI-225N(001)SS	GARVIN	\$2,161,373.46	\$2,212,913.26	\$51,539.80	\$0.00	2.38% Overrun bridge rehab
NHPPI-3500-(062)SS	OKLAHOMA	\$5,018,449.68	\$4,992,010.37	\$0.00	(\$26,439.31)	0.00% Paid incentive for early completion
SBR-230N(024)SB	HARPER	\$405,947.50	\$405,678.93	\$0.00	(\$268.57)	0.00% Overrun traffic control
SBR-244C(060)SB	MCCLAIN	\$843,437.51	\$958,430.16	\$114,992.65	\$0.00	13.63% Overrun bridge rehab and bird netting
SBR-3500(076)SB	GARVIN	\$609,925.77	\$597,478.11	\$0.00	(\$12,447.66)	0.00%
SSP-257B(059)RW	OSAGE	\$67,025.00	\$66,925.00	\$0.00	(\$100.00)	0.00%
SSP-3500(071)PM	GARVIN	\$2,278,614.41	\$2,150,556.82	\$0.00	(\$128,057.59)	0.00%
SSR-248C(046)SR	MARSHALL	\$2,965,802.00	\$2,382,903.08	\$0.00	(\$582,898.92)	0.00% Underrun paving
STP-114E(299)EH/STPG- 114A(141)AG	CLEVELAND	\$3,052,446.98	\$3,264,382.46	\$211,935.48	\$0.00	6.94% Overrun waterline
STP-201C(040)TR	ADAIR	\$22,990.00	\$18,780.09	\$0.00	(\$4,209.91)	0.00%
STP-208B(064)3P	CADDO	\$875,398.60	\$845,490.83	\$0.00	(\$29,907.77)	0.00%
STP-225C(072)PM	GARVIN	\$8,373,922.00	\$8,985,000.25	\$611,078.25	\$0.00	7.30% Paid incentive for early completion and smoothness bonus
STP-239D(032)CI	LATIMER	\$414,307.66	\$433,709.79	\$19,402.13	\$0.00	4.68% Flood repair
STP-255A(450)AG	OKLAHOMA	\$2,868,868.00	\$3,267,556.32	\$398,688.32	\$0.00	13.90%
STP-270F(035)3B	TEXAS	\$338,543.30	\$250,219.08	\$0.00	(\$88,324.22)	0.00% Underrun joint seal and repair
Grand Total		\$39,527,137.89	\$40,076,951.79	\$1,484,740.95	(\$934,927.05)	52.77%

FOR PRESENTATION AT THE COMMISSION MEETING OF AUGUST 3, 2020

AGENDA ITEM NO.

100

SUBJECT:

PROPOSED BID OPENINGS

COUNTY:

STATEWIDE

This item consists of the final October 2020 bid opening for \$64,656,780, and the tentative November 2020 bid opening for \$160,404,926.

The Department recommends Commission approval of the final October 2020, and the tentative November 2020 bid openings.

	PROJECT	S AV	VARDED	Р	ROJECT	s aw	AWARDED		
LETTING MO	NTH		TOTAL	LETTING MONTH			TOTAL		
JULY	2018	\$	80,626,238	JULY	2019	\$	198,338,808		
AUGUST	2018	\$	26,827,650	AUGUST	2019	\$	47,460,042		
SEPTEMBER	2018	\$	83,030,236	SEPTEMBER	2019	\$	30,450,469		
OCTOBER	2018	\$	83,661,671	OCTOBER	2019	\$	86,317,051		
NOVEMBER	2018	\$	205,993,127	NOVEMBER	2019	\$	100,182,781		
DECEMBER	2018	\$	_	DECEMBER	2019	\$	-		
JANUARY	2019	\$	72,327,830	JANUARY	2020	\$	152,348,707		
FEBRUARY	2019	\$	65,671,551	FEBRUARY	2020	\$	107,297,269		
MARCH	2019	\$	38,083,890	MARCH	2020	\$	63,688,215		
APRIL	2019	\$	100,665,648	APRIL	2020	\$	88,401,664		
MAY	2019	\$	146,374,234	MAY	2020	\$	166,889,675		
JUNE	2019	\$	101,798,131	JUNE	2020	\$	44,395,646		
TOTAL		\$	1,005,060,206	TOTAL		\$	1,085,770,327		

JobPiece	CD Highway MILES	Adv Con	Federal	State	Other	Total
32855 (04)	6 CO RD 2.950 RESURFACE	0.00	500,000.00	0.00	900,000.00 (A)	1,400,000.00
BEAVER	RESURFACE BEGIN AT INTERSECTION 2.92 MILES ON NS162 TO EW23.9 STP -204C (034) CI	NS162 AND EW27/US270 E	EXTENDING NORTH			
31144 (04)	5 COBRGE 0.190 BRIDGE & APPROACHES	0.00	180,265.00	0.00	580,641.00 (A)	760,906.00
BLAINE	BRIDGE AND APPROACHES OVER WEAN & 2.9 MI. S. OF JCT. US-270/SH- STP -206C (066) CI		PPROX. 3.0 MI. W.			
34446 (04)	7 0.000	0.00	2,040,000.00	0.00	0.00	2,040,000.00
CADDO	PAVEMENT MARKING DISTRICTS III, IV, V AND VII: I MULTIPLE LOCATIONS, 204 MILES HSIPG -208F (096) TR	RUMBLE STRIPS AND PAVEME	NT MARKINGS			
32762 (04)	4 USO81 0.200 BRIDGE REHABILITATION	0.00	0.00	4,347,540.00	0.00	4,347,540.00
CANADIAN	US-81; NB OVER THE CANADIAN RIV	TER APPROX. 2.2 MILES N	OF SH-66 JCT			
 34278 (04)	SBR -011N (104) SB 2 US271 0.800	0.00		55,000.00	0.00	275,000.00
CHOCTAW	BRIDGE PAINTING DISTRICT 2 BRIDGE PREVENTIVE M NBI: 17269 17272	AINTENANCE [PAINT]				
	STP -NBIP (533) 3B	0.00			0.00	
34778 (04) CHOCTAW	2 US271 0.100 JOINT SEAL/REPAIR DISTRICT 2 BRIDGE PREVENTIVE M NBI: 17289 17290		100,000.00	42,000.00	5.00	220,200,000
	8 SH016 0.100			88,573.40	0.00	442,867.01
CREEK	BRIDGE & APPROACHES SH-16 OVER WEST SPRING CREEK,					
	STP -219C (077) PM					
32843 (04)	4 CO RD 2.720 GRADE, DRAIN & SURFACE	0.00	1,000,000.00	0.00	2,000,000.00 (A)	3,000,000.00
GARFIELD	SOUTHGATE RD. FROM 0.1 MILES E	AST OF US-81, EXTEND EA	ST 2.9 MILES			
	STP -224C (077) CI					
33752 (04)	4 USO60 0.200 BRIDGE REHABILITATION	0.00		1,200,000.00	0.00	1,200,000.00
GARFIELD	US-60/412: OVER TURKEY CREEK,	1.3 MILES EAST OF MAJOR	C/L			
32922 (04)	SBR -224N (082) SB 3 SH074 0.740	0.00	509,588.91	0.00	0.00	509,588.91
GARVIN	A.D.A. PROJECTS FOR COMPLIANCE SH-74: A.D.A. FROM 0.14 MI SOU SH-29: FROM 0.11 MI WEST OF TH	TH OF JCT SH-29/SH-74,	EXT NORTH 0.34 MI; XT EAST 0.30 MI			
	STP -225C (082) AD				0.00	1,565,000.00
34453 (04)	4 0.000 PAVEMENT MARKING	0.00	1,565,000.00	0.00	0.00	1,565,000.00
GRANT	DISTRICTS IV AND VIII: RUMBLE MULTIPLE LOCATIONS, 156.5 MILE HSIPG -227F (047) TR		KINGS			
32325 (04)	F 5 COBRGE 0.020	0.00	283,567.00	0.00	70,891.00 (A)	354,458.00
GREER	BRIDGE & APPROACHES BRIDGE AND APPROACHES OVER UNN & 3.4 MI. E. OF MANGUM STP -228D (019) CI	AMED CREEK ON EW-151, A	PPROX. 3.0 MI. S.			
32331 (04)	3 CO RD 5.270	0.00	500,000.00	0.00	1,500,000.00 (A)	2,000,000.00
JOHNSTON	RESURFACE CORD: ON BULLARD CHAPEL RD (NS SH-78/NS359 JCT. & EXT. N. 5.3 STP -235C (052) CI		EAST OF TISHOMINGO	0		
28439 (04)	4 COBRGE 0.040	0.00	640,000.00	0.00	160,000.00 (A)	800,000.00
KINGFISHER	BRIDGE & APPROACHES COUNTY BRIDGE ON EW-67 OVER TO WEST OF HENNESEY STP -237D (051) CI	DRKEY CREEK, 4.5 MILES S	OUTH AND 2.4 MILES			

JobPiece	CD Highway	miles	Adv_Con	Federal	State	Other	Total
32953 (04)	4 US077	1,600	0.00	1,247,922.00	0.00	0.00	1,247,922.00
LOGAN	US-77: FROM SOU	S FOR COMPLIANCE ITH INDUSTRIAL BLA ICT, EAST 0.75 MII	D NORTH 1.6 MILES TO E TO DREXEL	SH-33 AND SH-33 FF	пом		
	STP						
33067 (04)	3 COBRGE BRIDGE & APPROA	0.030	0.00	200,000.00	0.00	550,000.00 (A)	750,000.00
MCCLAIN			141, APPROX. 5.9 MILE	S WEST OF CRINER			
	STP -244D	(071) CI _					
31276 (04)	2 COBRGE	0.050	0.00	500,000.00	0.00	1,541,000.00 (A)	2,041,000.00
MCCURTAIN	1,1 MI N OF BET	OVER EAST FORK GLO	OVER RIVER AND OVERFLO 15B. NBIS 9812 AND 90		AND		
32839 (04)	1 US266	0.690	0.00	450,000.00	0.00	0.00	450,000.00
MCINTOSH	US-266: A.D.A. RAMPS)	FOR COMPLIANCE FROM 4TH ST TO M (047) AD	AIN (REMOVE AND REPAIR	SIDEWALK AND ADD A	ADA		
32832 (04)	6 CO RD	3,020	0.00	500,000.00	0.00	847,000.00	1,347,000.00
MAJOR	RESURFACE		ND SOUTH 3.0 MILES			(A)	
	STP -247C	(029) CI					
33275 (04)	4 ENHAN	0.000	0.00	138,772.00	0.00	65,693.00	204,465.00
	PEDESTRIAN / B	IKE IMPROVEMENTS				(B)	
AMOHALINO	OKLAHOMA CITY:	WILL ROGERS TRAI	. AMENITIES				
33277 (04)	4 ENHAN	0.000 IKE IMPROVEMENTS	0.00	166,856.00	0.00	76,089.00 (B)	242,945.00
OKLAHOMA		SHARTEL IMPROVEM	ents				
	TAP -255D	(528) AG					
33746 (04)	4 ISO35 BRIDGE REHABIL	0.200 TTATTON	0.00	0.00	1,363,790.00	0.00	1,363,790.00
OKLAHOMA			ILES NORTH OF CLEVELAN	ID CL			
	SBR3500						4,551,454.64
24262 (04)	8 SH018 BRIDGE & APPRO	0.500 ACHES	0.00	0.00	4,551,454.64	0.00	4,551,454.64
OSAGE			ES NORTH OF THE PAWNES	r c/r			
	SSP	(104) <u>ss</u>					
29587 (04)	8 USO 60 BRIDGE & APPRO	ACHES	0.00		481,107.85	0.00	2,402,392.60
OSAGE	US-60 OVER SAL	T CREEK, 1.2 MI W	EST OF THE JCT OF SH-1	1.8			
··	NHPP -257N	(060) ss					
27983 (04)	8 SH099	0.230	0.00	0.00	10,099,902.00	0.00	10,099,902.00
PAWNEE	BRIDGE & APPRO SH-99: ARKANSA		T NORTH OF CLEVELAND,	NORTH TO OSAGE C/I	•		
	SSP -259B	(056) SS					
33451 (04)	8 USO 64	0.200	0.00	0.00	2,100,000.00	0.00	2,100,000.00
**************************************	BRIDGE REHABIL		RT ROAD OVER US-64, Co	OWSKIN BOAD OVER HS	3-64.		
PAWNEE	BEAR GLEN ROAD	OVER US-640VER US (058) SB		ONDITE NOIS OF SERVICE			
27026(04)	2 US271	0.020	0.00	1,975,864.80	1,317,243.20	0.00	3,293,108.00
PUSHMATAHA	1.6 MI NORTH C	MPLING & UNNAMED OF CHOCTAW C/L	CREEK				
		3 (076) PM		494 000 00	0,00		484,000.00
32957 (04) PUSHMATAHA		0.460 S FOR COMPLIANCE TMI EAST OF THE U	0.00 JS-271/SH-3 JCT, EXT.		0.00	0.00	203/000.00
FOORPHIAMA		, and or int (S TITION S SOLI MAL.				
	NHPP -264N	1 (074) AD					

7/22/2020 8:05.06

OKLAHOMA DEPARTMENT OF TRANSPORTATION FINAL OCTOBER 2020 BID OPENING

Page 3 of 3 JBP_LETTEMP_BID.rpt

JobPiece	CD Highway	MILES	Adv Con	Federal	State	Other	Total
32968 (04)	3 ѕноээ	1.600	0.00	130,500.00	0.00	0.00	130,500.00
SEMINOLE	SH-99/US270: SE US-270, BEGIN		SOUTH OF JCT US-270, I SH-99, EXTEND EAST		мі;		
30362 (04)	7 SH053 BRIDGE & APPROA	0.500 ACHES	0.00	3,798,908.80	949,727.20	0.00	4,748,636.00
STEPHENS		NE CREEK & O'FLOW 8	.6 & 8.7 MIS. W. OF	SH89			
32998 (04)	6 ENHAN	0.000		1,400,000.00		175,000.00	1,575,000.00
TEXAS		KE IMPROVEMENTS				(B)	
	TAP -270E	(040) TP					
33408 (04)	6 ѕн095	0.500	0.00	126,000.00	0.00	0.00	126,000.00
TEXAS	A.D.A. PROJECTS SH-95 4TH STREE	FOR COMPLIANCE T TO PECAN ST.					
	STP						
31083 (04)	8 IS444 BRIDGE REHABILI	0.200	0.00	2,399,998.88	600,000.75	0.00	2,999,999.63
TULSA			CATED .9 MI N OF SH	51			
	NHPPI -4440-	- (008) PM				6—————————————————————————————————————	
33818 (04)	8	0.000	0.00	1,600,000.00	400,000.00	0.00	2,000,000.00
TULSA	SIGNING SIGN PROJECTS -	- VARIOUS LOCATIONS	14				
	STP -272F	(270) PM				~	
33820 (04)	8	0.000	0.00	800,000.00	200,000.00	0.00	1,000,000.00
TULSA	SIGNING OVERHEAD SIGN I	REPLACE AND REPAIRS	- VARIOUS LOCATION				
	STP -272F	(271) PM				<u> </u>	
33002 (04)	1 SH051	0.010	0.00	600,878.00	0.00	367,042.00 (B)	967,920.00
WAGONER		IKE IMPROVEMENTS OWN STREETSCAPE PHA	SE 1			127	
MAGONAN							
						160,126.00	833,458.00
33003 (04)	6 ENHAN PEDESTRIAN / B:	0.000 IKE IMPROVEMENTS	0.00	673,332.00	0.00	(B)	055/450.00
WOODS		OWN STREETSCAPE PHA	SE 2				
	TAP	(037) TP	=				
33004 (04)	6 ENHAN	0.000	0.00	638,397.00	0.00	153,529.50 (B)	791,926.50
WOODS		IKE IMPROVEMENTS ROUTES TO SCHOOL PR	OJECT			N=4.	
	TAP -276D	(038) TP				· — · — · · - · ·	

OTHER FUNDING CATEGORIES:

- (A) CO. IMPROVE. ROAD & BRIDGE
- (B) LOCAL /CITY MATCHING FUNDS

PREPARED BY PROGRAMS DIVISION

JobPiece	CD Highway MILES	Adv Con	Federal	State	Other	Total
 29511 (04)	5 SH034 0.500	0.00	0.00	5,199,608.92	0.00	5,199,608.92
ВЕСКНАМ	BRIDGE & APPROACHES SH-34: OVER FARMRAIL RAILRO NORTH OF SH-152 SSP -205C (090) I	ad and RCB at unnammed CK 5	5.5 MILES			
27913 (11)	5 SH003 6.410	0.00	6,263,132.00	1,565,783.00	0.00	7,828,915.00
BLAINE	widen & RESURFACE SH-3: BEGIN 5.0 MILES EAST 6.41 MILES TO THE KINGFISE NHPP -017N (261)		A AND EXTEND EAST			
25909 (17)	2 US069 1.000	0.00	0.00	5,324,000.00	0.00	5,324,000.00
BRYAN	PORT OF ENTRY US-69 APPROX 1.0 MILE NORTH FORMERLY ACNHPPY-207N (012) BSAP -207N (012)		PORT OF ENTRY			
32971 (04)	2 USO69 0.100 RESURFACE	0.00	0.00	500,000.00	0.00	500,000.00
BRYAN	REPAIR SURFACE ON/OFF RAMPS	AT COLBERT WEIGH STATION S	SOUTH BOUND			
	- 	<u>M</u>				2,618,593.00
34764 (04)	2 US069 0.500 GRADE, DRAIN & SURFACE	0.00	0.00	2,618,593.00	0.00	2,618,593.00
BRYAN	US-69 / SH-91 INTERCHANGE N	ODIFICATION				
 28811 (04)	SSP -013N (182) I	0.00	600,000.00	0.00	150,000.00	750,000.00
CLEVELAND	ENHANCEMENT	. MULTIMODAL PATH EXTENTION	(ALONG 24TH AVE		(A)	
		<u>sh</u>				
31506 (04)	3 CT ST 0.320 WIDEN & RESURFACE	0.00	4,012,056.00	0.00	1,003,014.00 (A)	5,015,070.00
CLEVELAND	ROBINSON ST, FROM BROOKHAVI					
28804 (04)	7 SH005 2.100	NG	5,600,000.00	1,400,000.00	0.00	7,000,000.00
COTTON	GRADE, DRAIN, BRIDGE & SURFA SH-5: FROM 3.8 MIS SOUTH AL BRIDGES	CE ND EAST OF SH-65 EXTEND E. 7	2.1 MILES INCLUDING	; 5		
		<u>M</u>		500,000.00	0.00	500,000.00
33449 (04)	8 SH051 0.200 BRIDGE REHABILITATION	0.00 NAMED CREEK, 6.5 MI EAST O	0.00 F JCT SH-99	300,000.00	0.00	300,000.00
CREEK			C VOI DI 33			
30331 (04)	SBR -219B (079) 5 ISO40B 0.500	0.00	8,210,726.37	2,052,681.85	0.00	10,263,408.22
CUSTER	BRIDGE & APPROACHES I-40B OVER THE WASHITA RIV	ER, 0.5 MILE EAST OF THE US	-183 JCT IN CLINTON	١.		
	NHPP -220N (074)	PM			= -	
26374 (04)	4 US060 4.380 PAVEMENT REHABILITATION	0.00	4,318,219.69	1,850,665.58	0.00	6,168,885.27
GARFIELD		IN ENID N. APPROX. 4.4 MILE	s to the sh-45 JCT			
	STP	PM		418040		
27830 (04)	3 SH019 0.350 BRIDGE & APPROACHES	0.00	1,062,621.13	1,062,620.10	0.00	2,125,241.23
GARVIN	SH-19 OVER PEAVINE CREEK,	7.53 MI EAST OF US-77				
		<u>PM</u>				
32936 (04) GRADY	7 SH092 0.250 A.D.A. PROJECTS FOR COMPLISH-92: FROM .30 MI SOUTH C	0.00 ANCE F JCT.SH-37/SH-92, EXT. NOR	133,972.00 TH 0.25 MI. (TUTTL)	0.00	0.00	133,972.00
		AD				
29845 (04)	4 ISO35 0.100 BRIDGE & APPROACHES	0.00			0.00	9,000,000.00
KAY		CKWELL NORTHERN RAILROAD 8.	6 MIS. N. OF SH 11			
	NHPPI -3500- (101)	PM	war			

JobPiece	CD Highway	MILES		Adv Con	Federal	State	Other	Total
27945 (04)	4 SH051	7.530		0.00	6,346,860.00	8,217,340.00	0.00	14,564,200.0
KINGFISHER	GRADE, DRAIN, BRID SH-51: FROM US-8 REPLACEMENT OVER STP -237C	1 IN HENNES CAMP CREEK	SEY EAST, 7.53	MI INCLUDES	RCB EXTENSIONS & R	СВ		
30431 (04)	2 SH063	0.100		0.00	0.00	750,000.00	0.00	750,000.0
LEFLORE	BRIDGE REHABILIT SH-63 OVER RICHM	OND CREEK,		r of arkansas	STATE LINE			
33124 (04)	SBR -240C -	0.000 S		0.00	960,000.00	0.00	240,000.00	1,200,000.0
OKLAHOMA	RESURFACE RESURFACING OF R LOCATED WITHIN T	ENO AVE BET					(A)	
33347 (04)	4 CT ST			0.00	772,500.00	0.00	0.00	772,500.0
OKLAHOMA	SAFETY IMPROVEME MIDWEST CITY: PE TIP ID 10881 - S STPG -255F	DESTRIAN SI	00% SAFETY CAP		ARIOUS LOCATIONS			
24331 (04)	2 SH031	2.300		0.00	5,482,599.98	3,655,066.65	0.00	9,137,666.6
PITTSBURG	GRADE, DRAIN, BRID SH-31 FROM 1.13			T 2.30 MI				
			<u>s</u>					 45,000.0
34559 (04)	3 ISO40 BRIDGE REPAIR	0.100		0.00	0.00	45,000.00	0.00	45,000.0
POTTAWATOMIE	I-40: OVER HEIGH OVER US-177 SB 8 SAP -4000		ST OF THE OKLA					
27031 (04)	8 SH020	3.900		0.00	39,388,034.30	9,846,955.53	0.00	49,234,989.8
	GRADE, DRAIN, BRID	CE C CIDEAC	170					
ROGERS		LES EAST OF	TULSA COUNTY	LINE EAST TO	.65 MILE EAST OF			
	SH-20: FROM 4 MI VERDIGRIS RIVER	LES EAST OF	TULSA COUNTY	LINE EAST TO	.65 MILE EAST OF	3,065,981.00	0.00	3,065,981.0
	SH-20: FROM 4 MI VERDIGRIS RIVER STP -266B 3 SH003E BRIDGE REHABILIT SH-3E OVER LITTI (REDECK)	(081) E 0.020 PATION LE RIVER, 6.	TULSA COUNTY M 83 MI SOUTH OF			3,065,981.00	0.00	3,065,981.0
29595 (04) SEMINOLE	SH-20: FROM 4 MI VERDIGRIS RIVER STP -266B 3 SH003E BRIDGE REHABILIT SH-3E OVER LITTI (REDECK) SBR -9595	(081) E 0.020 CATION LE RIVER, 6.	TULSA COUNTY				0.00	
	SH-20: FROM 4 MI VERDIGRIS RIVER STP -266B 3 SH003E BRIDGE REHABILIT SH-3E OVER LITTI (REDECK)	(081) E 0.020 CATION LE RIVER, 6. (004) S 0.040 CATION	TULSA COUNTY M 83 MI SOUTH OF	0.00 US-270	0.00			
	SH-20: FROM 4 MI VERDIGRIS RIVER STP -266B 3 SH003E BRIDGE REHABILIT SH-3E OVER LITTI (REDECK) SBR -9595 6 SH003 BRIDGE REHABILIT	(081) E 0.020 CATION LE RIVER, 6. (004) S 0.040 CATION LTA CREEK, 2	TULSA COUNTY M 83 MI SOUTH OF	0.00 US-270 0.00 EAVER C/L	0.00	650,000.00	0.00	650,000.0
29595 (04) SEMINOLE 33901 (04)	SH-20: FROM 4 MI VERDIGRIS RIVER STP -266B 3 SH003E BRIDGE REHABILIT SH-3E OVER LITTI (REDECK) SBR -9595 6 SH003 BRIDGE REHABILIT SH-3 OVER CHIQUIT	(081) E 0.020 CATION LE RIVER, 6. (004) S 0.040 CATION LTA CREEK, 2 (260) S 1.000 DGE & SURFAC	TULSA COUNTY M 83 MI SOUTH OF BB 27. MI. W. OF B	0.00 US-270 0.00 EAVER C/L 0.00	0.00			650,000.0
29595 (04) SEMINOLE 33901 (04) TEXAS 26308 (04)	SH-20: FROM 4 MI VERDIGRIS RIVER STP -266B 3 SH003E BRIDGE REHABILIT SH-3E OVER LITTI (REDECK) SBR -9595 6 SH003 BRIDGE REHABILIT SH-3 OVER CHIQUI SBR -017N 8 CT ST GRADE, DRAIN, BRID	(081) E (081)	TULSA COUNTY M 83 MI SOUTH OF BB 27. MI. W. OF B	0.00 US-270 0.00 EAVER C/L 0.00	0.00	650,000.00	0.00	650,000.0
29595 (04) SEMINOLE 33901 (04) TEXAS 26308 (04)	SH-20: FROM 4 MI VERDIGRIS RIVER STP -266B 3 SH003E BRIDGE REHABILIT SH-3E OVER LITTI (REDECK) SBR -9595 6 SH003 BRIDGE REHABILIT SH-3 OVER CHIQUI SBR -017N 8 CT ST GRADE, DRAIN, BRII BROKEN ARROW: 23	(081) E (081)	TULSA COUNTY M 83 MI SOUTH OF BB 27. MI. W. OF B BB CE D3RD E. AVE.)	0.00 US-270 0.00 EAVER C/L 0.00	0.00	650,000.00	0.00	8,000,000.0
29595 (04) SEMINOLE 33901 (04) TEXAS 26308 (04) TULSA	SH-20: FROM 4 MI VERDIGRIS RIVER STP -266B 3 SH003E BRIDGE REHABILIT SH-3E OVER LITTI (REDECK) SBR -9595 6 SH003 BRIDGE REHABILIT SH-3 OVER CHIQUI SBR -017N 8 CT ST GRADE, DRAIN, BRII BROKEN ARROW: 23	(081) E (081)	TULSA COUNTY M 83 MI SOUTH OF BB 27. MI. W. OF B BB CE 13RD E. AVE.)	0.00 US-270 0.00 EAVER C/L 0.00 71ST TO 81S	0.00 0.00 1,600,000.00 r.	650,000.00	0.00 6,400,000.00 (A)	8,000,000.0
29595 (04) SEMINOLE 33901 (04) TEXAS 26308 (04) TULSA 32729 (04)	SH-20: FROM 4 MI VERDIGRIS RIVER STP -266B 3 SH003E BRIDGE REHABILIT SH-3E OVER LITTI (REDECK) SBR -9595 6 SH003 BRIDGE REHABILIT SH-3 OVER CHIQUI SBR -017N 8 CT ST GRADE, DRAIN, BRII BROKEN ARROW: 23 NHPP -172N 8 US075 BRIDGE REHABILIT	(081) E (081) E 0.020 PATION E RIVER, 6. (004) S 0.040 PATION TA CREEK, 2 (260) S 1.000 PATION CREEK, 2 (455) C 0.020 PATION CREEK OF COMMENT	TULSA COUNTY M 83 MI SOUTH OF BB 27. MI. W. OF B BB CE 13RD E. AVE.)	0.00 US-270 0.00 EAVER C/L 0.00 71ST TO 81S	0.00 0.00 1,600,000.00 F. 0.00 UCT. I-244 NB	0.00	0.00 6,400,000.00 (A)	8,000,000.0 750,000.0
29595 (04) SEMINOLE 33901 (04) TEXAS 26308 (04) TULSA 32729 (04) TULSA	SH-20: FROM 4 MI VERDIGRIS RIVER STP -266B 3 SH003E BRIDGE REHABILIT SH-3E OVER LITTI (REDECK) SBR -9595 6 SH003 BRIDGE REHABILIT SH-3 OVER CHIQUI SBR -017N 8 CT ST GRADE, DRAIN, BRIL BROKEN ARROW: 23 NHPP -172N 8 US075 BRIDGE REHABILIT US-75: BRIDGE RE SBR -014N 8 US075 BRIDGE REHABILIT SHOWS STANDARD	(081) E (081) E (081) E 0.020 PATION LE RIVER, 6. (004) S 0.040 PATION LETA CREEK, 2 (260) S 1.000 PATION LETA CREEK, 2 (265) S 1.000 PATION LETA CREEK, 2 (155) S 0.020 PATION LETA CREEK AL (111) S 0.200 PATION	TULSA COUNTY M 83 MI SOUTH OF BB 27. MI. W. OF B BB CE D3RD E. AVE.) -	0.00 US-270 0.00 EAVER C/L 0.00 71ST TO 81ST 0.00 MI NORTH OF 0	0.00 1,600,000.00 T. 0.00 TCT. I-244 NB	650,000.00	0.00 6,400,000.00 (A)	8,000,000.0
29595 (04) SEMINOLE 33901 (04) TEXAS 26308 (04) TULSA 32729 (04) TULSA	SH-20: FROM 4 MI VERDIGRIS RIVER STP -266B 3 SH003E BRIDGE REHABILIT SH-3E OVER LITTI (REDECK) SBR -9595 6 SH003 BRIDGE REHABILIT SH-3 OVER CHIQUI SBR -017N 8 CT ST GRADE, DRAIN, BRID BROKEN ARROW: 23 NHPP -172N 8 US075 BRIDGE REHABILIT US-75: BRIDGE RE SBR -014N 8 US075 BRIDGE REHABILIT US-75: ARCHER ST	(081) E (081) E 0.020 CATION LE RIVER, 6. (004) S 0.040 CATION TA CREEK, 2 (260) S 1.000 CGE & SURFAC GRD. ST. (15) (455) 0.020 CATION EHAB OVER AN (111) S 0.200 CATION EBRIDGE REI	TULSA COUNTY M 83 MI SOUTH OF BB 27. MI. W. OF B BB BB CE D3RD E. AVE.) - IG PACHE AVE, 2.8 BB HAB OVER US-75,	0.00 US-270 0.00 EAVER C/L 0.00 71ST TO 81ST 0.00 MI NORTH OF 0	0.00 1,600,000.00 T. 0.00 TCT. I-244 NB	0.00	0.00 6,400,000.00 (A)	8,000,000.0
29595 (04) SEMINOLE 33901 (04) TEXAS 26308 (04) TULSA 32729 (04) TULSA 32735 (04) TULSA	SH-20: FROM 4 MI VERDIGRIS RIVER STP -266B 3 SH003E BRIDGE REHABILIT SH-3E OVER LITTI (REDECK) SBR -9595 6 SH003 BRIDGE REHABILIT SH-3 OVER CHIQUI SBR -017N 8 CT ST GRADE, DRAIN, BRII BROKEN ARROW: 23 NHPP -172N 8 US075 BRIDGE REHABILIT US-75: BRIDGE RE SBR -014N 8 US075 BRIDGE REHABILIT US-75: ARCHER ST SBR -014N	(081) E (081)	TULSA COUNTY M 83 MI SOUTH OF BB 27. MI. W. OF B BB CE D3RD E. AVE.) -	0.00 US-270 0.00 EAVER C/L 0.00 71ST TO 81ST 0.00 MI NORTH OF 0	0.00 1,600,000.00 1.000 1.1000 1.000 1.000 1.000 1.000 1.000 1.000 1.000	650,000.00 0.00 750,000.00	0.00 6,400,000.00 (A)	650,000.0 8,000,000.0 750,000.0
29595 (04) SEMINOLE 33901 (04) TEXAS 26308 (04) TULSA 32729 (04) TULSA	SH-20: FROM 4 MI VERDIGRIS RIVER STP -266B 3 SH003E BRIDGE REHABILIT SH-3E OVER LITTI (REDECK) SBR -9595 6 SH003 BRIDGE REHABILIT SH-3 OVER CHIQUI SBR -017N 8 CT ST GRADE, DRAIN, BRID BROKEN ARROW: 23 NHPP -172N 8 US075 BRIDGE REHABILIT US-75: BRIDGE RE SBR -014N 8 US075 BRIDGE REHABILIT US-75: ARCHER ST	(1081) E (10	TULSA COUNTY M 83 MI SOUTH OF B 27. MI. W. OF B BB CE 93RD E. AVE.) - IG PACHE AVE, 2.8 BB HAB OVER US-75, SB	0.00 US-270 0.00 EAVER C/L 0.00 71ST TO 81ST 0.00 MI NORTH OF 0	0.00 1,600,000.00 T. 0.00 TCT. I-244 NB	650,000.00 0.00 750,000.00	0.00 6,400,000.00 (A) 0.00	3,065,981.0 650,000.0 8,000,000.0 750,000.0

7/22/2020 8:05.06

OKLAHOMA DEPARTMENT OF TRANSPORTATION TENTATIVE NOVEMBER 2020 BID OPENING

Page 3 of 3 JBP_LETTEMP_BID.rpt

JobPiece CD Highway MILES Adv Con Federal State Other Total
OTHER FUNDING CATEGORIES:

(A) LOCAL /CITY MATCHING FUNDS

PREPARED BY PROGRAMS DIVISION

ENDEANED DI ENGGRADO DIVIDION

FOR PRESENTATION AT THE COMMISSION MEETING ON AUGUST 3, 2020

AGENDA ITEM NO: 101

SUBJECT: Settlement for Damages to State Property

a) On August 20th, 2019, Mr. Cervantes was traveling northbound on I-35 near MM 97 in McClain County. Mr. Cervantes lost control of his vehicle while attempting to change lanes which resulted in a collision with a semi-truck and damage to a cable barrier. The cost to repair the cable barrier was \$4,400.00.

Mr. Cervantes was insured by GEICO Casualty Company with a policy limit of \$25,000. Total damages exceeds the policy limit, therefore, GEICO Casualty is offering to pay \$2,372.96 which is ODOT's prorated distribution. It is not cost effective to pursue the remaining balance. Acceptance of this settlement leaves a remaining balance of \$2,027.04, which is uncollectible.

b) On December 13th, 2018, Mr. Martin was traveling southbound on I-35 near 89th street in Cleveland County. Mr. Martin lost control of his vehicle while traveling at a high speed in rainy conditions causing a collision and resulting in damage to a fence and concrete barrier wall. The cost to repair the fence and barrier was \$9,470.00.

Mr. Martin was insured by State Farm Insurance Company with a policy limit of \$25,000. Total damage exceeds the policy limit, therefore, State Farm is offering to pay \$8,505.50. It is not cost effective to pursue the remaining balance. Acceptance of this settlement leaves a remaining balance of \$964.50, which is uncollectible.

On September 7th, 2007, Ms. Moreno was the owner of a vehicle traveling westbound on I-40 near off ramp at 1-44 in Oklahoma County. The vehicle was involved in an accident that resulted in damage to an attenuator. The cost to repair the attenuator was \$9,517.00.

Ms. Moreno was not insured at the time of the accident and therefore a judgement was entered against her. Ms. Moreno has made payments to date totaling 3,253.17. Due to Ms. Moreno's hardship, ODOT is requesting to settle this claim. It will be burdensome for all parties involved to enforce this judgement and pursue the remaining balance. Acceptance of this settlement leaves a remaining balance of \$6,263.83, which is uncollectible.

- d) On May 1st 2002, Ms. Davis was traveling on SH-78 near Durant in Bryan County when her vehicle left the roadway. This accident resulted in damage to a bridge rail. The cost to repair the bridge rail was \$2,004.93.
 - Ms. Davis was not insured at the time of the accident and therefore a judgement was entered against her. Ms. Davis has made payments to date totaling 1,070.84. Due to Ms. Davis' hardship, ODOT is requesting to settle this claim. It will be burdensome for all parties involved to enforce this judgement and pursue the remaining balance. Acceptance of this settlement leaves a remaining balance of \$934.09, which is uncollectible.
- e) On April 15th 2014, Mr. Shockley Jr. was traveling northbound on county road Bethel crossing over I-40 in Oklahoma County. Mr. Shockley departed the roadway striking a concrete barrier causing damage. The damage from the concrete barrier struck a semi-truck and resulted in another collision causing damage to a cable barrier. The cost to repair the concrete and cable barrier was \$15,686.83.

Mr. Shockley was not insured at the time of the accident and therefore a judgement was entered against him. Mr. Shockley has made payments to date totaling \$50.00. Due to Mr. Shockley's hardship, ODOT is requesting to settle this claim. It will be burdensome for all parties involved to enforce this judgement and pursue the remaining balance. Acceptance of this settlement leaves a remaining balance of \$15,636.83, which is uncollectible.

Title 69, Section 1002 of the Oklahoma Statutes provides the Transportation Commission with the authority to settle claims which it may have against any person for damages to facilities belonging to the Department.

The Department recommends and requests acceptance of this settlement offer

FOR PRESENTATION AT THE COMMISSION MEETING ON AUGUST 3, 2020

AGENDA ITEM: 102

SUBJECT: Presentation of the proposed CIRB 5 Year County Work Plan (2021-2025)

LOCATION: Statewide - All Commission Districts

The Department has worked with the County Circuit Engineering Districts from across the State to compile an update to the 5 Year CIRB plan.

Funding for the CIRB program is currently derived from a portion of the revenues accruing from the Motor Vehicle and Registration Act as authorized in HB 2249.

The Plan was developed with consideration for the critical needs of the County Transportation System within the financial constraints of funding projected to be available to the program.

The CIRB Plan to improve the county road system includes:

- Approximately \$879 million in improvements
- Replacement or rehabilitation of 313 county bridges
- Replace or restore 151 Structurally Deficient or Functionally Obsolete
- 22 bridges incorporating recycled I-40 Crosstown bridge beams
- Improvements to 585 miles of county roads