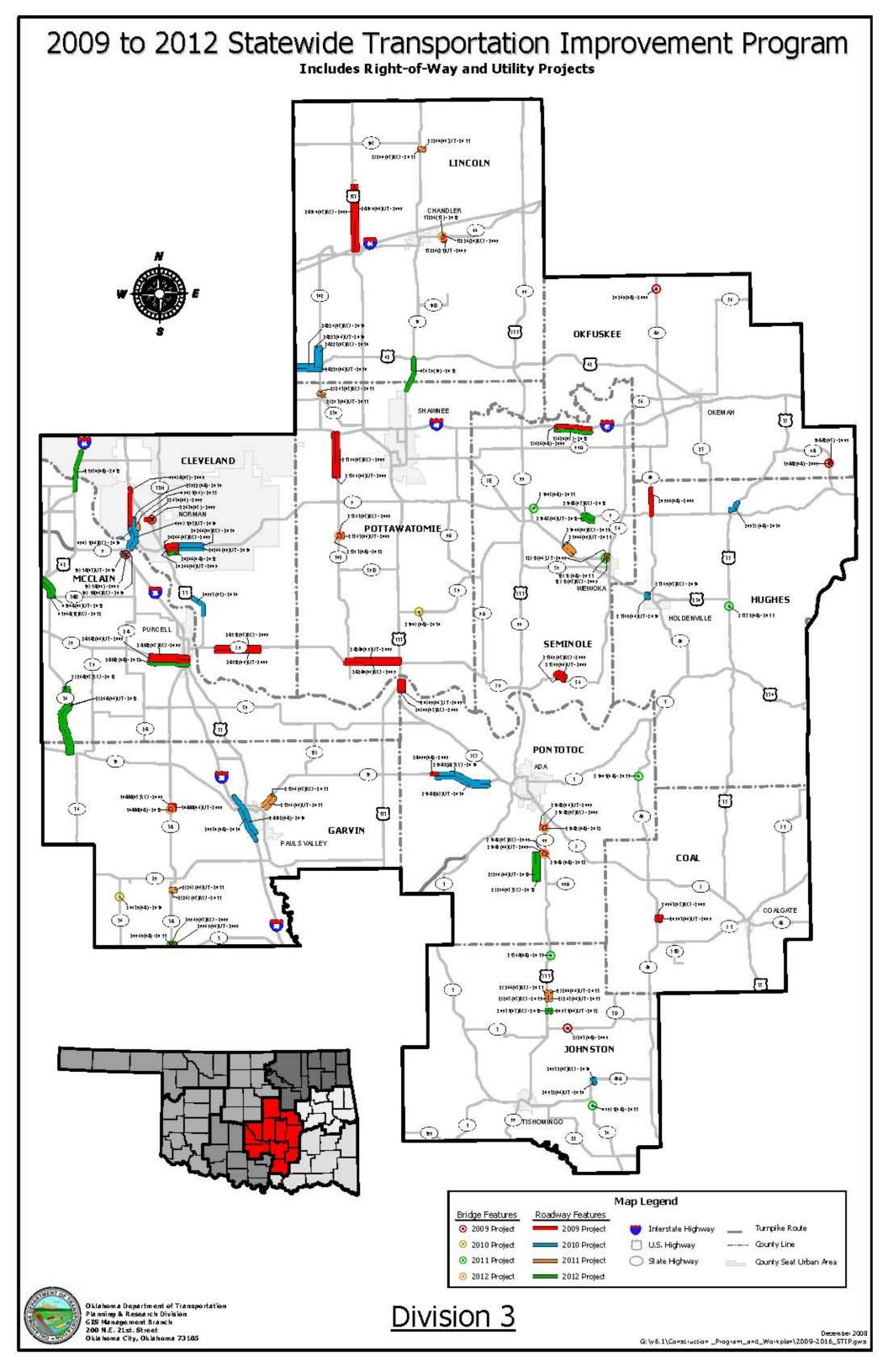
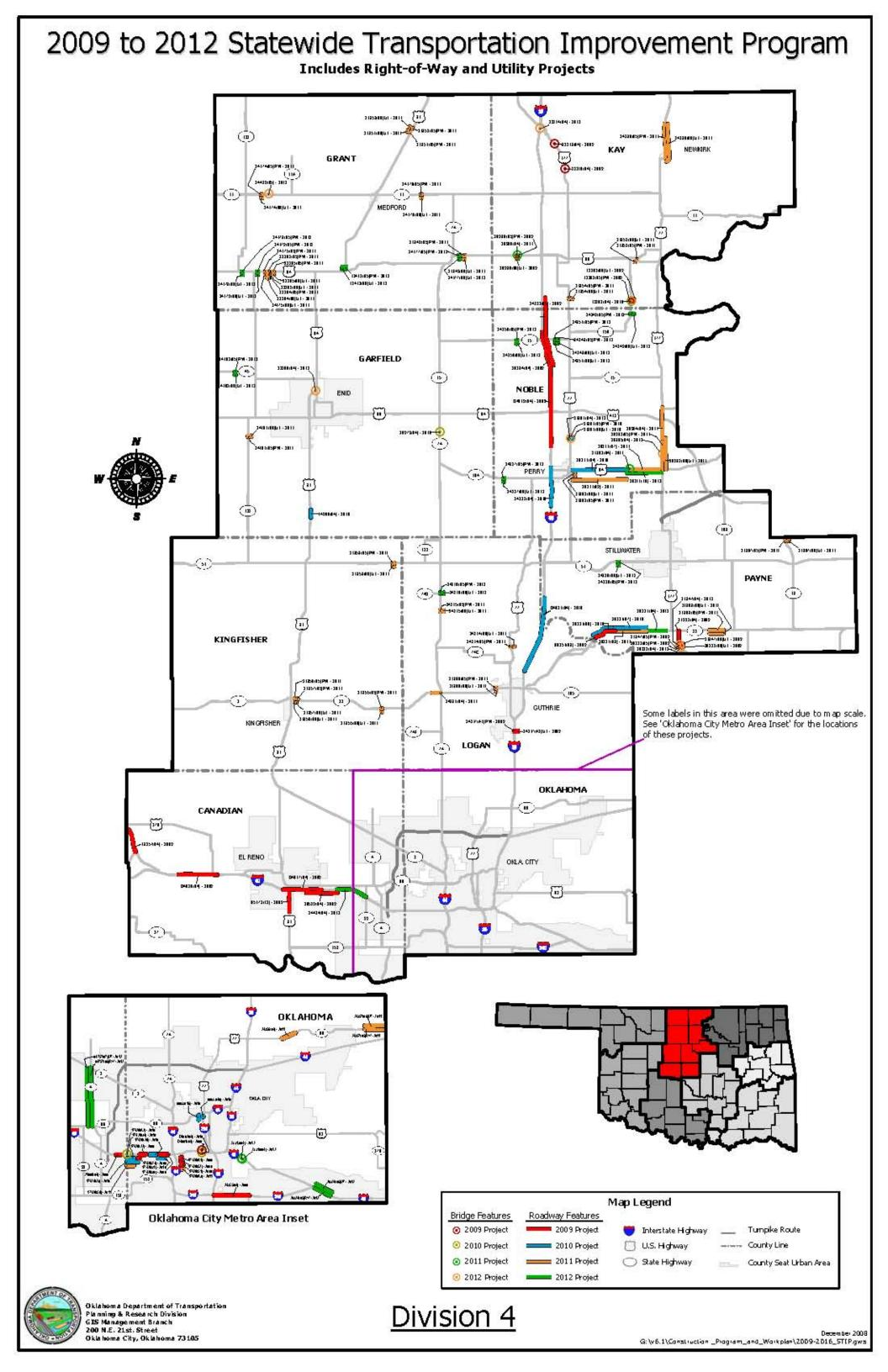


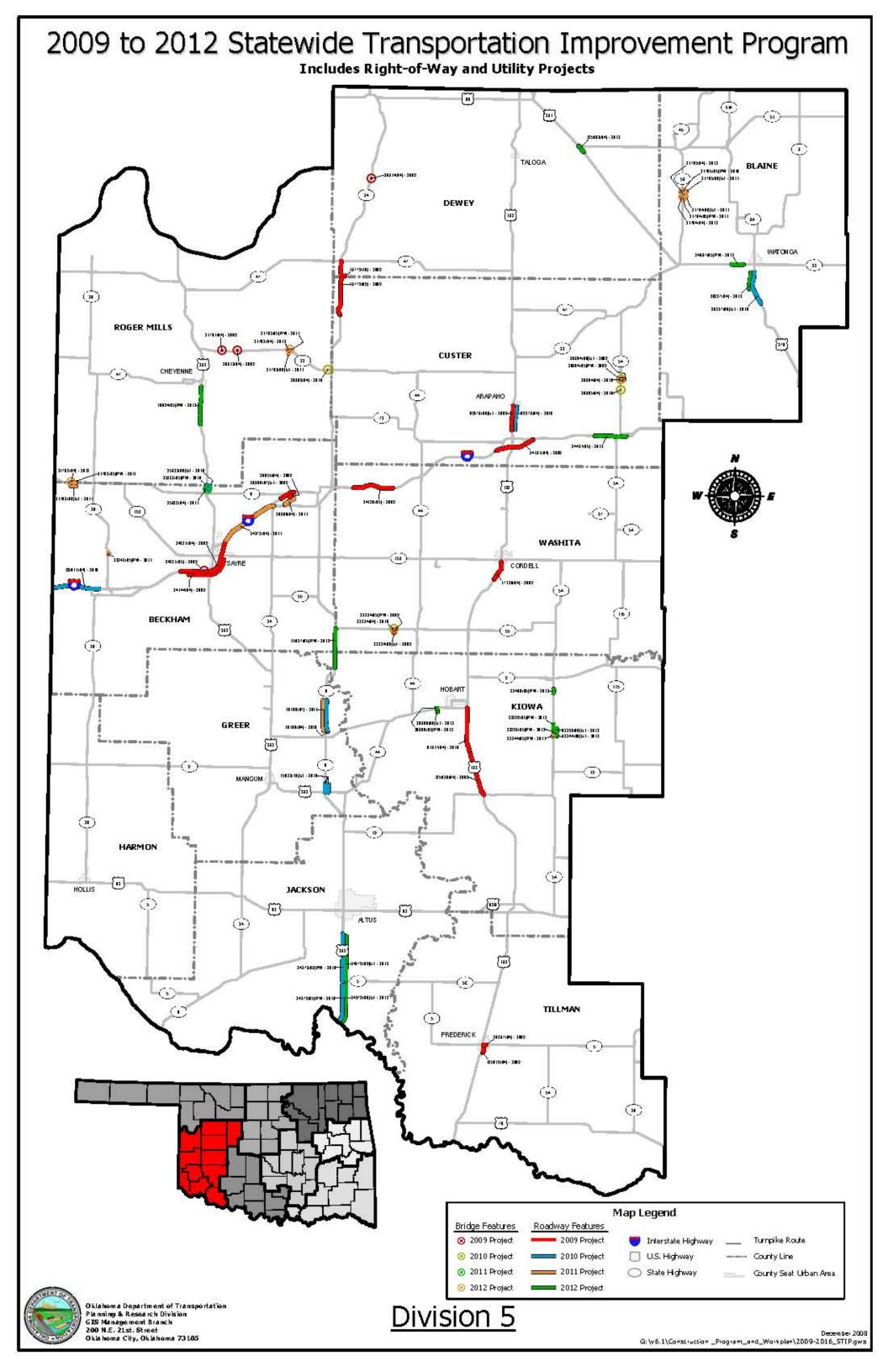
2009 to 2012 Statewide Transportation Improvement Program Includes Right-of-Way and Utility Projects See Division 1 for project in this area-Map Legend Roadway Features Bridge Features **3** LEFLORE LATIMER 2011 Project == 2011 Project State Highway County Seat Urban Area PITTSBURG 2012 Project 20 12 Project (w); **ATOKA** PUSH MATA HA MCCURTAIN CHOCTAW Oklahoma Department of Transportation Planning & Research Division GIS Management Branch

200 N.E. 21st. Street Oklahoma City, Oklahoma 73:105 Division 2

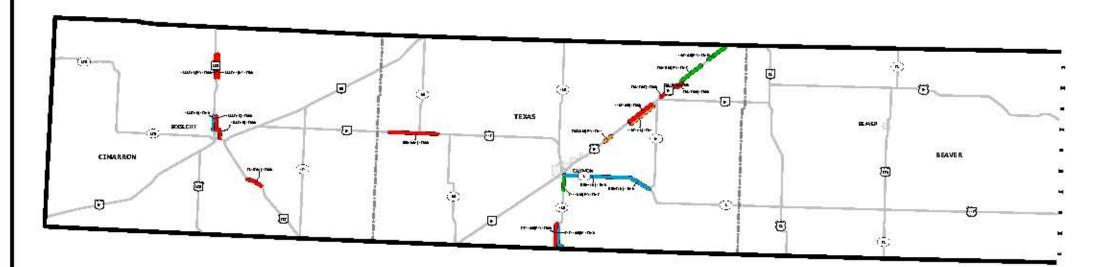
December 2008 G:\/d::/\Carsurector_Program_erd_Worksite/2009-2016_S:1P.qwa

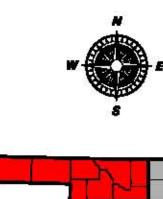






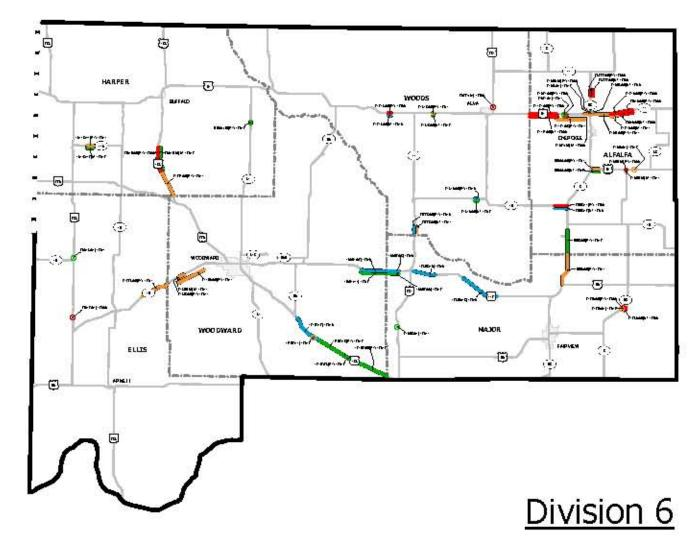
2009 to 2012 Statewide Transportation Improvement Program Includes Right-of-Way and Utility Projects

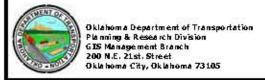


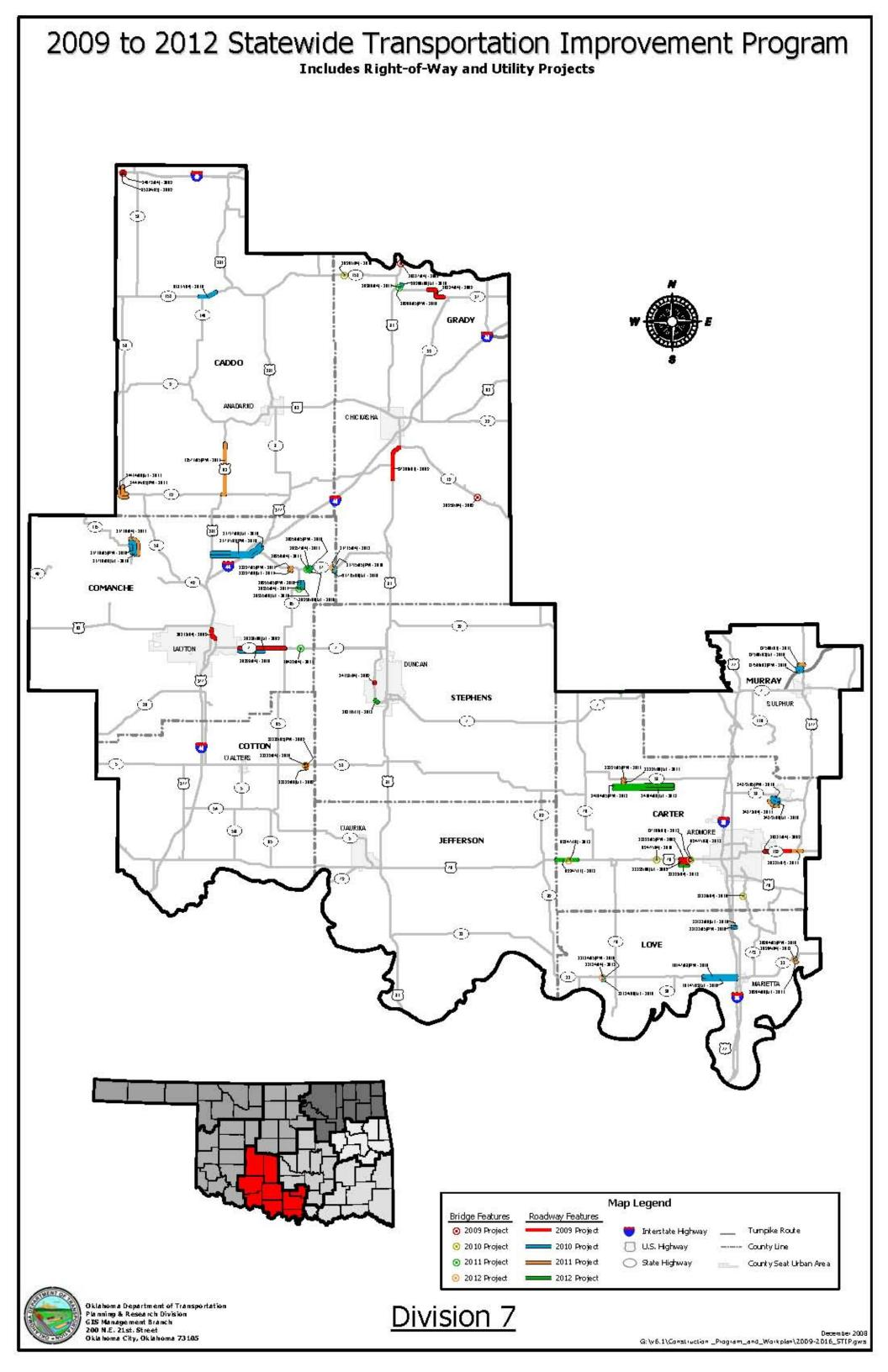




Map Legend				
Bridge Features	Roadway Features			
⊗ 2009 Project	2009 Project	Interstate Highway		Turnpike Route
2010 Project	2010 Project	U.S. Highway		County Line
⊗ 2011 Project	2011 Project	State Highway	100	County Seat Urban Area
g 2012 Project	2012 Project			

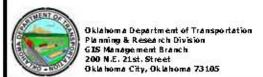






2009 to 2012 Statewide Transportation Improvement Program Includes Right-of-Way and Utility Projects NOW ATA CRAIG BARTLESVILLE (P) OTTAWA RACTHUSKA OSAGE ROGERS PAWNEE **DELAWARE** 1 d (41A) (F) See Division 1 for the project in this area TULSA CREEK Map Legend Roadway Features Bridge Features Turnpike Route 😈 Interstate Highway U.S. Highway ---- County Line 2011 Project State Highway 2011 Project County Seat Urban Area 2012 Project 2012 Project 3120144-311

Some labels in this area were omitted due to map scale. See 'Tulsa Metro Area Inset' for identification of these projects.



Tulsa Metro Area Inset

CREEK

TULSA

Division 8